

## CHEHALIS RIVER BASIN FLOOD WARNING SYSTEM UPDATE

JULY 18, 2019

DAVID C. CURTIS, PH.D.

WEST CONSULTANTS









# 



# NEEDS ASSESSMENT

- IMPROVE RIVER FORECAST
  - PRECIPITATION MONITORING
  - SNOW PACK MONITORING
  - IMPROVE STREAM GAGING
  - RESERVOIR LEVELS & RELEASE PLANS
  - DAM FAILURE WARNING
- IMPROVE COMMUNICATION
  - WEB-BASED DATA AND WARNING



# DESIGN/BUILD FLOOD WARNING SYSTEM

# • GUIDING PRINCIPALS

COST EFFECTIVE
LEVERAGE EXISTING RESOURCES
IMMEDIATE BENEFITS



Water • Environmental • Sedimentation • Technology

# DESIGN/BUILD FLOOD WARNING SYSTEM

- IMPROVE MONITORING NETWORK
  - 8 RAIN/TEMPERATURE STATIONS
  - 2 RAIN/TEMPERATURE/STREAM STATIONS
- INTERNET DATA AND WARNING
- INUNDATION MAPPING







#### NWS GAGE UPGRADE – SKOOKUMCHUCK RIVER AT CENTRALIA, WA - 12026600










#### NWS GAGE UPGRADE - CHEHALIS RIVER AT CENTRALIA, WA - 12025500



WEST

Consultants, Inc.





# NEW GAGES IN THURSTON COUNTY





### Total Sensors in Chehalis System: 260

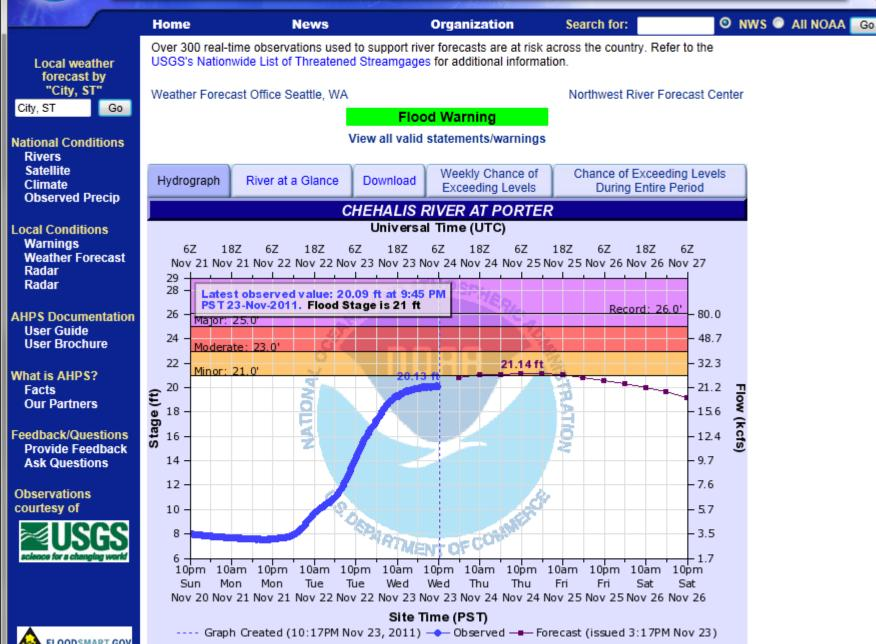


 $\circ \bigcirc$ 





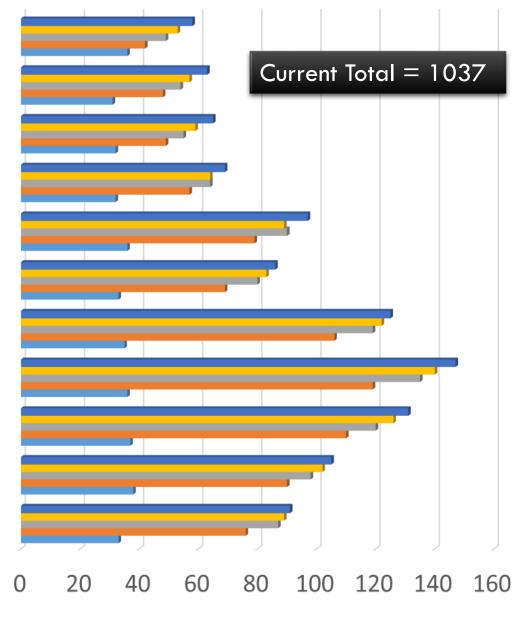




### **High Water Alerts**

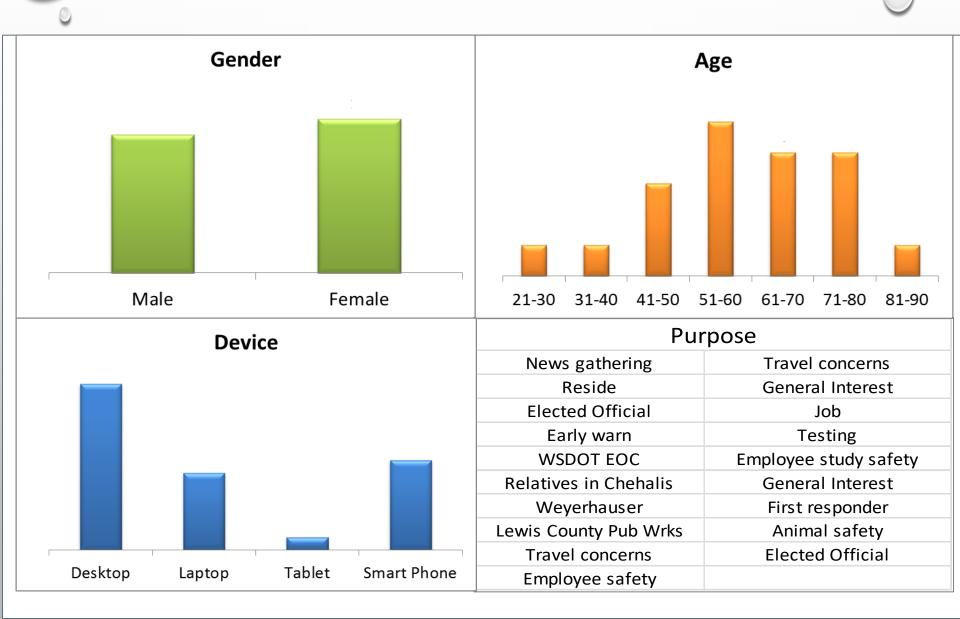
■ 2018/19 ■ 2017/18 ■ 2016/17

#11 Chehalis River Near Montesano #10 Wynoochee River Near Montesano #9 Satsop River Near Satsop #8 Chehalis River At Porter #7 Chehalis River Near Grand Mound #6 Skookumchuck River Near Bucoda #5 Skookumchuck River At Centralia #4 Chehalis River At Centralia #3 Newaukum River Near Chehalis #2 Chehalis River Near Doty #1 Chehalis River Near Pe Ell



**2015/16 2014/15** 

# HIGH WATER ALARM USER SURVEY



## **KEY BENEFITS**

### SITUATIONAL AWARENESS

- EMPLOYEE/STAFF SAFETY
- **RESIDENCE SAFETY**
- TRAVEL PLANNING
- INCREASED WEBSITE USAGE
- INCREASE VISIBILITY OF THE FLOOD AUTHORITY

### INUNDATION MAPPING







#### Moderate

### Action





#### Major

Major

16

### Minor





### Chehalis River at Centralia, WA

1917

Millen

MilitaryiR

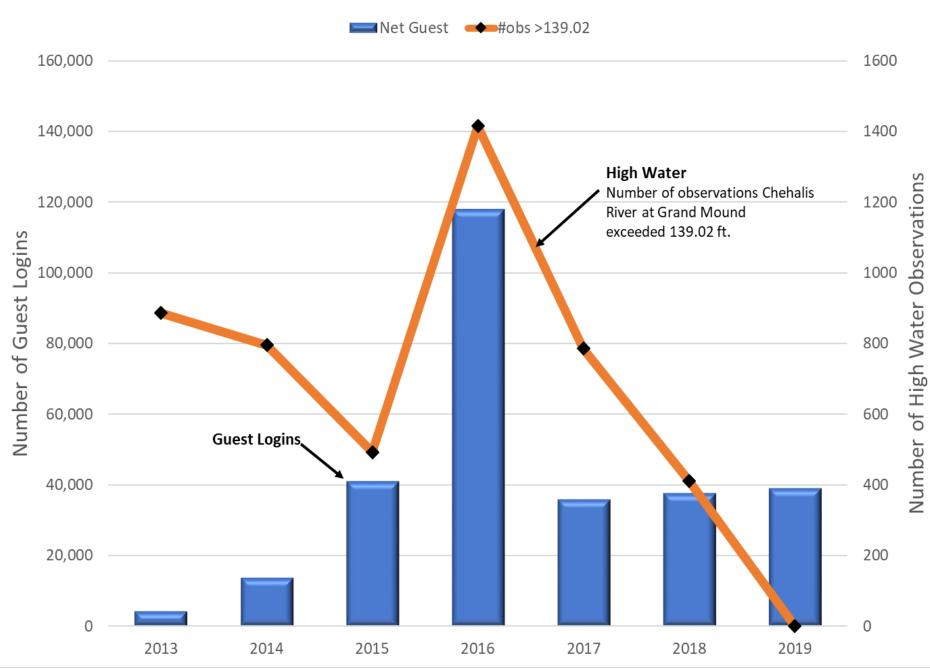
ProvidencelLn

Current NWS Forecast	
<	53.27 ft
3.	5/6/2014 11:30 AM
	(observed value)
River Stage (ft) Hover mouse over river stage to show corresponding flood map	
	61.0
	61.6
	62.6
	63.6
	64.6
Minor Flood Stage	
	65.6
	66.6
	67.6
Moderate Flood Stage	
	68.6
	<u>69.6</u>
	70.6
	71.6
Major Flood Stage 72.6	
	73.6
	74.6
	76.1

+ -

Inundated area at river stage 69.6 ft.

### Chehalis Web User Access





### WEB CAMS

### Wynoochee River at Montesano



#### Chehalis River at Mellen Street Bridge



### GETTING READY FOR THE 2019-20 FLOOD SEASON

- INSTALL 3<sup>RD</sup> WEBCAM AT SATSOP RIVER MONTE ELMA BRIDGE
- ADDRESS/RESOLVE PE ELL GAGE SITUATION
- IMPLEMENT OUTREACH CAMPAIGN
- RESOLVE NWS HADS QUESTIONS
- TRAINING WEBINAR IN OCTOBER/NOVEMBER

### JAMES LEE WITT LOCAL AWARD FOR EXCELLENCE IN FLOODPLAIN MANAGEMENT

French Wetmore

Lara Fowler

Mark Sigler

Orlando Howell

David Curtis

Cleveland, Ohio