Chehalis River Basin Flood Authority

Reducing Flood Damage <u>and</u>
Restoring Aquatic Species

City of Chehalis July 11, 2022

Scott Boettcher

Staff, Chehalis River Basin Flood Authority 360/480-6600 scottb@sbgh-partners.com

Today's Presentation

Describe the "Flood Authority"

#1 -- Local Projects

#2 -- Flood Warning System

#3 - Role



- Touch on "Office of Chehalis Basin" and "Chehalis Basin Strategy"
- Allow time for discussion

State Law

"The primary purpose of the office is to aggressively pursue implementation of an integrated strategy and administer funding for long-term flood damage reduction and aquatic species restoration in the Chehalis river basin." (RCW 43.21A.730)





Office of Chehalis Basin

Chehalis Basin Board

https://chehalisbasinstrategy.com/



Chehalis River Basin Flood Authority

- Formed in 2008
- Focused on flood hazard mitigation
- **Decision-making**
 - informed by science
 - protective of Basin residents/communities
 - environmentally appropriate
- **Jurisdictions** represented (see inter-local agreement)
 - Grays Harbor County (2008)
 - City of Aberdeen (2008)
 - City of Cosmopolis(2011)
 - City of Hoquiam (2017)
 - City of Montesano (2008)
 Town of Pe Ell (2008)
 - City of Oakville (2008)

- ➤ Lewis County (2008)
 - City of Centralia (2008)
 - City of Chehalis (2008)
- City of Napavine (2011)



- > Thurston County (2008)
 - Town of Bucoda (2008)



Local Projects (#1)

- 1. Reduce flood damage.
- 2. Protect people, property, infrastructure.
- 3. Improve readiness, response, resiliency.
 - Drinking Water (Boistfort, Bucoda).
 - Wastewater (Montesano, Pe Ell).
 - Emergency Response (Grays Harbor County, Chehalis-Centralia Airport).
 - Regional Economic Infrastructure (Montesano, Port of Chehalis, Port of Grays Harbor).
 - Community Protection (Aberdeen, Adna, Bucoda, Centralia, Chehalis, Chehalis Tribe, Cosmopolis, Hoquiam, Oakville).

State Capital Budget:

2012-13 -- \$ 5.0M

2013-15 -- \$10.7M

2015-17 -- \$15.7M

2017-19 -- \$ 9.6M

2019-21 -- \$ 6.3M

2021-23 -- <u>\$ 4.1M</u>

\$51.4M



Flood Warning (Basin-wide).

Local Projects (Completed 2012-23)



=7-11-2022 **=**



COMPLETED – Chehalis-Centralia Airport

Local Projects (Chehalis)





New Pump -- 2017



Old Pump – 1940s





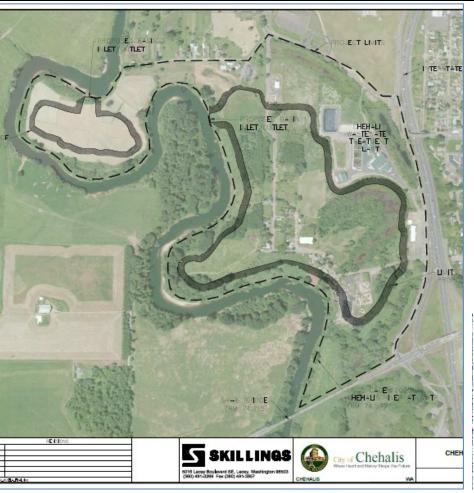
Widening/Repairing Levee – 2014 7-11-2022

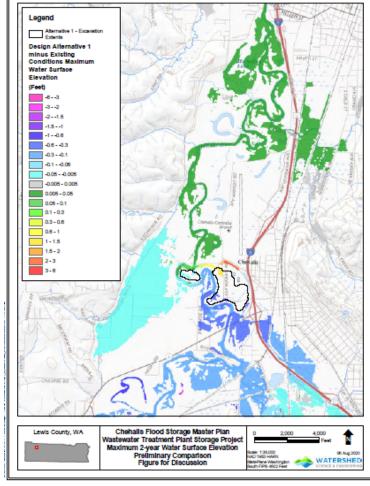
January 2022

- New Pump Cost = \$1.1M
- Widening Levee = \$1.2M
- ROI = Substantial (~\$9M annual in local and state tax revenues)
- 1/2022 High-water event = Airport stayed operational

UNDERWAY – Flood Storage Project

Local Projects (Chehalis)







UNDERWAY – Chehalis Industrial Park:"Regionalized Floodwater Management Approach"

Local Projects (Chehalis Industrial Park)

BEFORE THE BOARD OF COUNTY COMMISSIONERS LEWIS COUNTY, WASHINGTON

IN THE MATTER OF:

RESOLUTION NO. 20-163

APPROVE A .09 ("DISTRESSED COUNTIES") GRANT AGREEMENT WITH LEWIS COUNTY FLOOD CONTROL DISTRICT #1

WHEREAS, by Resolution the Lewis County Board of County Commissioners approve funding in the amount of \$156,000.00 for the Flood Reduction Projects in the LCFCD #1 a project to serve future demand, a project that meets the definition of a "public facility" under RCW 82.14.370; and

WHEREAS, the Comprehensive Economic Development Strategy (CEDS) is a list of projects maintained by the Lewis County Economic Development Council (EDC) (RCW 82.14.370); and

WHEREAS, Lewis County Flood Control District #1 application for funding of the Flood Reduction Projects in the LCFCD #1 project has been recommended for approval and listing in the CEDS by the Distressed Counties/Rural Economic Development Public Facilities Advisory Committee, the Committee created to recommend projects for listing in the CEDS; and

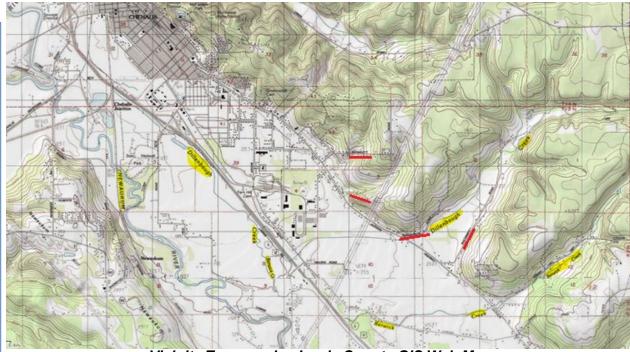
WHEREAS, the Lewis County Flood Control District #1 application is also supported by the attached Grant Agreement prepared by the EDC pursuant to the CEDS, which Agreement is incorporated herein by reference; and

WHEREAS, it is in the best interest of the citizens of Lewis County that the funds requested by CEDS be authorized in order to allow completion of the "Flood Reduction Projects in the LCFCD #1" a project that supports economic development in our community.

NOW THEREFORE BE IT RESOLVED that the Lewis County Board of County Commissioners (BOCC) approves the Flood Reduction Projects in the LCFCD #1 project as a public facility for purposes of RCW 82.14.370 and amends the Community Economic Development Strategies (CEDS) list to include that project in the county's overall economic development plan; and

NOW THEREFORE BE IT FURTHER RESOLVED that the BOCC authorizes Lewis County to enter into the attached Grant Agreement with the Lewis County Flood Control District #1, for the Flood Reduction Projects in the LCFCD #1 project, in the amount of \$156,000.00 using monies from the "Distressed Countles Fund," all in accordance with RCW 82.14.370 and applicable law.

DONE IN OPEN SESSION this 18th day of May, 2020.



Vicinity Topography, Lewis County GIS Web Map



2019 Flooding, Rick Rouse



COMPLETED – China Creek

Local Projects (Centralia)

Our Views: China Creek an Example of Success in Chehalis Basin



China Creek is seen at near the Pine Street and Rock Street intersection in Centralia.

PETE CASTER / FILE PHOTO
Posted Friday, March 12, 2021 4:12 pm

March 12, 2021

By The Chronicle Editorial Board

Second Phase of China Creek Flood Mitigation and Fish Habitat Improvement Work Underway in Centralia

Dirt Work: Project Aims to Add More Water Storage, Reduce Flooding Downstream



June 28, 2021







COMPLETED – Boistfort Valley Water Pre-Sedimentation Pond

Local Projects (Boistfort Valley)











COMPLETED (2014) – WWTP Flood Prevention Dike Project

Local Projects (Pe EII)







- ✓ Project = Design/construct 900' dike (between Chehalis r. and WWTP).
- \checkmark Cost = \$521,000.
- Photos = https://www.ezview.wa.gov/site/alias_1492/35040/default.aspx#peell.
- ✓ Website = https://www.ezview.wa.gov/site/alias 1782/34858/overview.aspx

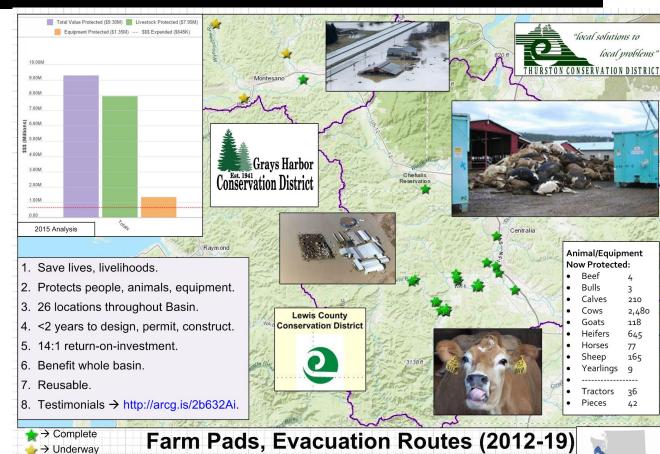


COMPLETED – Farm Pads (Lewis and Grays Harbor counties)

Local Projects (Farm Pads)

January 2022 Flood Event (Bob Amrine, Lewis CD):

- Farm pads worked for those who used their pads (animals did not drown like in 2007 and equipment was saved).
- Farmers were grateful that their livelihoods could continue, and their animals were out of harm's way (though in some cases they wish they had larger pads for more equipment).



Contact: Scott Boettcher; Staff, Chehalis River Basin Flood Authority; 360/480-6600; scottb@sbgh-partners.com

www.ezview.wa.gov/chehalisfloodauthority

12 of 19



Washington State

Conservation Commission




Flood Warning System (#2)









- Developed with State Capital Budget \$.
- ✓ Maintained with local \$.



Flood Warning System (2022 Flood Event)

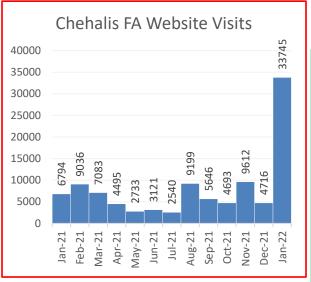
Flood Warning System Works!

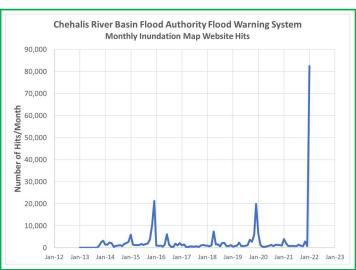
The Flood Authority's flood warning system website was incredibly active during the January flood. Nearly 25,000 individual user logins were recorded and the flood inundation maps received almost 75,000 hits, providing vital information to the community during the flood emergency. Dave Curtis, West Consultants, 2/01/2022

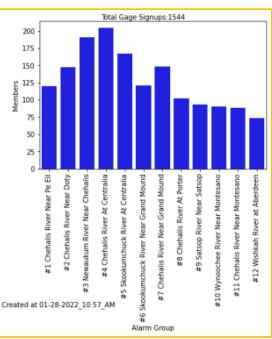
Unknown contact said:

"Our house flooded in '96 and '07--we like to be prepared The gauges and alerts give us more peace of mind. Info=peace of mind"

Survey Respondent, 2/01/2022









7-11-2022

Flood Authority Role (#3)

Local Resolutions Favoring Basin-Wide Solution

	84 KB 1.3 MB 610 KB 862.3 KB 76 KB	2020 2021 2020 2021	08/05/20 01:25 PM 03/18/21 05:27 AM 07/15/20 10:38 AM
Bucoda 2020-06-09 2020-04.pdf Bucoda 2021-02-08 2021-01.pdf Centralia 2016-11-08 2652.pdf Centralia 2020-05-26 2718.pdf	610 KB 862.3 KB	2020	
Bucoda 2021-02-08 2021-01.pdf Centralia 2016-11-08 2652.pdf Centralia 2020-05-26 2718.pdf	862.3 KB		07/15/20 10:38 AM
Centralia 2016-11-08 2652.pdf Centralia 2020-05-26 2718.pdf		2021	
Centralia 2020-05-26 2718.pdf	76 KB		03/18/21 05:11 AM
		2016	07/15/20 10:38 AM
Centralia 2021-02-09 2733.pdf	809.8 KB	2020	07/15/20 10:39 AM
	1 MB	2021	03/18/21 09:11 AM
Chehalis 2010-02-22 5-2010.pdf	40.8 KB	2010	07/15/20 10:39 AM
Chehalis 2016-10-24 19-2016.pdf	40.2 KB	2016	07/15/20 10:39 AM
<u> Chehalis 2020-04-27 6-2020.pdf</u>	239 KB	2020	07/15/20 10:39 AM
Chehalis 2021-02-08 2-2021.pdf	553.8 KB	2021	03/18/21 05:10 AM
Cosmopolis 2020-05-20 2020-01.pdf	122 KB	2020	07/15/20 10:40 AM
₹ CRBFA 2021-01-21 Resolution.pdf	130.3 KB	2021	03/18/21 05:09 AM
CRBFA Letter Re NEPA DEIS 11-13-2020 (additional 11-19-2020).pdf	252.7 KB	2020	02/01/21 09:12 AM
CRBFA Letter Re NEPA DEIS 11-13-2020.pdf	3.5 MB	2020	02/01/21 09:12 AM
Final CRBFA Letter Re DEIS 4-21-2020.pdf	293 KB	2020	02/01/21 09:11 AM
₹ Grays Harbor County 2016-11-14 2016-129.pdf	98.6 KB	2016	07/15/20 10:40 AM
₹ Grays Harbor County 2020-05-19 2020-054.pdf	92.8 KB	2020	07/15/20 10:40 AM
	126.2 KB	2021	04/07/21 10:19 AM
₹ <u>Hoquiam 2021-04-12 2021-12.pdf</u>	110.1 KB	2021	04/16/21 10:14 AM
Moquiam 2020-08-10 2020-12.pdf	88.8 KB	2020	08/14/20 03:52 PM
Lewis County 2016-10-24 16-287.pdf	71.7 KB	2016	07/15/20 10:40 AM
Lewis County 2020-05-11 20-154.pdf	651 KB	2020	07/15/20 10:40 AM
Lewis County 2021-02-01 21-046.pdf	1.2 MB	2021	03/18/21 05:10 AM
Montesano 2020-06-10 959.pdf	503.2 KB	2020	07/15/20 10:41 AM
Napavine 2020-07-28 20-07-110.pdf.pdf	463.1 KB	2020	07/29/20 11:25 AM
₫ Oakville 2020-07-20 424.pdf.pdf	288.5 KB	2020	07/21/20 12:06 PM
₹ Pe Ell 2010-04-06 184.pdf	56.9 KB	2010	07/15/20 10:41 AM
Pe Ell 2010-12-28 192.pdf	56.4 KB	2010	07/15/20 10:41 AM
Pe Ell 2012-09-18 201.pdf	55.4 KB	2012	07/15/20 10:41 AM
Pe Ell 2016-11-15 232.pdf	76.7 KB	2016	07/15/20 10:42 AM
₹ Pe Ell 2020-06-01 251.pdf 7-11-	2022	020	07/15/20 10:42 AM
- P- FIL 2024 02 02 250 - 46	134 KB	2021	03/18/21 05:11 AM

- Help local communities identify, develop, implement <u>local flood</u> hazard solutions.
- ✓ Appoint 3 of 7 members to <u>Chehalis Basin Board</u> (current appointees are Vickie Raines, Edna Fund, Jay Gordon).
- Provide <u>local perspective</u> to Basin-Wide solution discussions.
- ✓ Advocate for <u>balanced</u>
 <u>basin-wide fish and flood</u>
 <u>solutions</u> (see local
 resolutions library <u>here</u>).
- ✓ Work as a team. 15 of 19



Office of Chehalis Basin, **Chehalis Basin Strategy**



Office of Chehalis Basin

Chehalis Basin Board

https://chehalisbasinstrategy.com/












OFFICE OF CHEHALIS BASIN













































TOWN of BUCODA 7-11-2022





Looking Ahead

- ✓ Proposed Flood Retention Facility DRAFT EISs were issued February 2020 (SEPA) and September 2020 (NEPA). Chehalis River Basin Flood Control Zone District (project proponent) working diligently to provide refinements and clarifications for FINAL EIS. Final EISs are currently scheduled for release in late 2022/early 2023.
- ✓ **Local Projects** 2023-25 call for local projects issued June 30, 2022 (due 8/03/2022). https://www.ezview.wa.gov/site/alias_1492/37773/2023-25-local-projects-recruitment-process.aspx

✓ Sign-Up For Email Gage Alerts – <u>www.chehalisriverflood.com</u>





Key Contacts

Vickie Raines, Grays Harbor County Representative

Chair, Chehalis River Basin Flood Authority Chair, Chehalis Basin Board 360/249-3731

vraines@co.grays-harbor.wa.us

Edna Fund, Lewis County Representative

Vice-Chair, Chehalis River Basin Flood Authority *Member*, Chehalis Basin Board 360/269-7514

dutch@localaccess.com

Tony Ketchum, Chehalis Representative

Member, Chehalis River Basin Flood Authority 360/269-2818

tketchum@ci.chehalis.wa.us

Scott Boettcher

Staff, Chehalis River Basin Flood Authority 360/480-6600

scottb@sbgh-partners.com



Thank You!

This Presentation:

Available at "Chehalis River Basin Flood Authority" Website at https://www.ezview.wa.gov/site/alias 1492/34490/outreach education.aspx

Email Distribution Lists:

Megan Sathre (Flood Authority)

megan.sathre@lewiscountywa.gov

Cindy Bradley (Office of Chehalis Basin)

Cindy.Bradley@ecy.wa.gov



Also -- Key Links

Key Organizations:

- Chehalis River Basin Flood Authority -- <u>www.ezview.wa.gov/chehalisfloodauthority</u>
- 2. Office of Chehalis Basin -- https://ecology.wa.gov/About-us/Get-to-know-us/Our-Programs/Office-of-Chehalis-Basin
- 3. Chehalis Basin Board -- https://www.ezview.wa.gov/site/alias 1962/37068/chehalis basin board.aspx

Key Activity Areas:

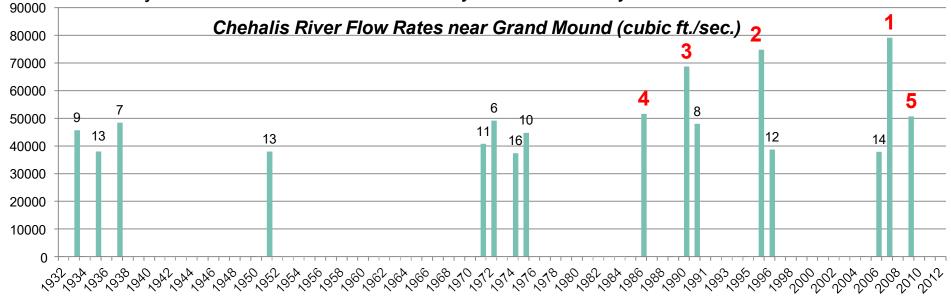
- 1. Local Projects -- https://www.ezview.wa.gov/site/alias 1492/34489/local projects.aspx
- Flood Warning System -- <u>www.chehalisriverflood.com</u>
- Chehalis Basin Strategy -- <u>www.chehalisbasinstrategy.com</u>
 - ASRP -- https://chehalisbasinstrategy.com/asrp/
 - CFAR -- https://chehalisbasinstrategy.com/cfar/
 - Proposed Retention Project -- https://chehalisbasinstrategy.com/proposed-project/
 - Chehalis River Basin Flood Control Zone District -- https://www.chehalisriverbasinfczd.com/
 - State EIS (SEPA) -- https://chehalisbasinstrategy.com/sepa-process/
 - Federal EIS (NEPA) -- https://chehalisbasinstrategy.com/federal-envl-review/
 - Flood Retention Facility (visualization) -- https://www.youtube.com/watch?app=desktop&v=cKTejUE3WsU
 - Skookumchuck Dam -- https://chehalisbasinstrategy.com/skookumchuck-dam-study/
 - LAND -- https://chehalisbasinstrategy.com/local-actions-non-dam-alternative/

<u>Also</u> → Sign-Up for Email Gage Alerts – https://chehalis.onerain.com/upload/files/6a9bf8e2-f04b-4165-8a9f-ce031d5db6b4.pdf



Also -- Background

- Ranked high flow events (1932 2012) . . .
 - I-5 closed 1990, 1996, 2007, 2009.
 - □ Five largest events since 1986 -- Frequent floods are getting worse and damage is increasing . . .
 - □ 100 year flood estimate -- *Increased by 33% in last 30 years.*





Also -- Background

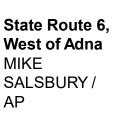
2007 Storm -- \$938M Basin-wide damage, \$300M lost economic activity (WA).



Exit 77 (I-5) in Chehalis STEVE RINGMAN / SEATTLE TIMES



City of Centralia STEVE RINGMAN / SEATTLE TIMES





← Photos Source: LEWIS COUNTY,
DIVISION OF EMERGENCY
MANAGEMENT
22 of 19

