### **CBB Proposal & Funding Request**

# Reach-Scale Planning, Investment Keys Road Bridge to SR107 Bridge

Solving today's habitat, infrastructure, and farmland threats through tomorrow's opportunities.









## **Today's Presentation**

- 1. Reach (Anthony)
- 2. PoGH Haul Road Erosion (Randy)
- 3. Proposal & Funding Request (Scott)
- 4. Discussion (All)

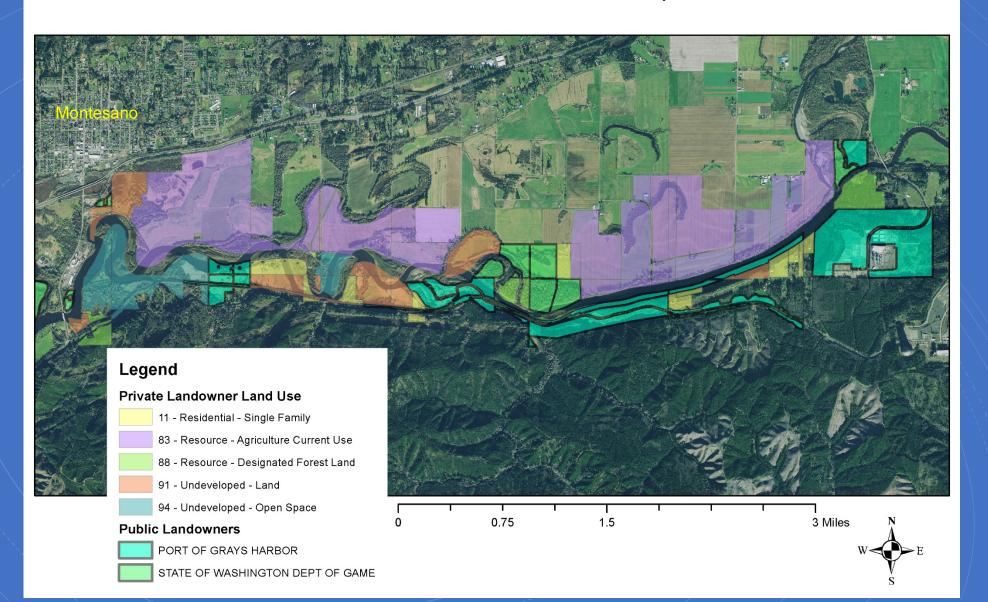
#### 1. Reach



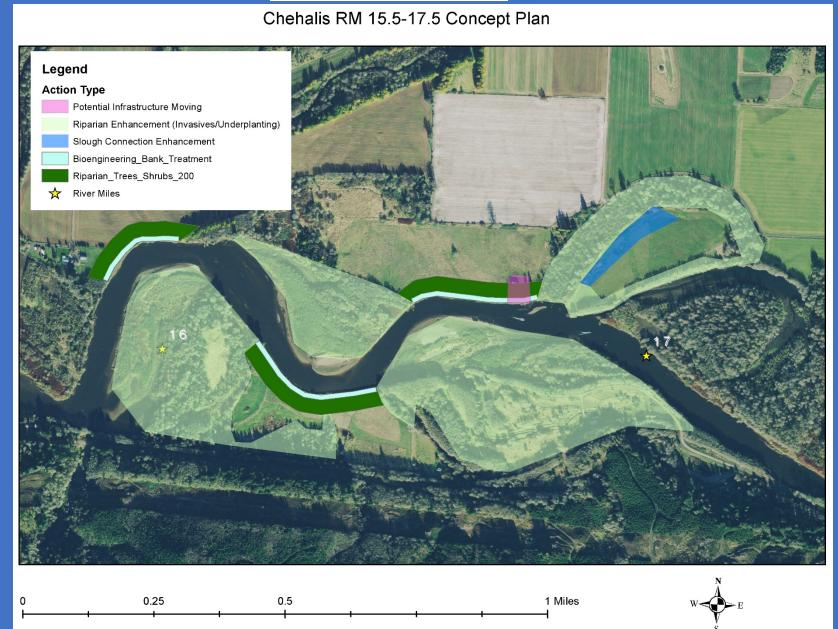
- ✓ 7.5 river miles
- ✓ Significant salmon, steelhead, bull trout migration corridor
- ✓ Long history of farming, commercial/industrial uses, natural resource-based economies
- ✓ Many landowners, many properties
- ✓ Challenging erosion, channel migration, habitat, built-environment issues
- ✓ Sea-level rise predictions are significant
- ✓ ASRP priority implementation area for the Estuary Ecological Region

## 1. Reach (cont.)

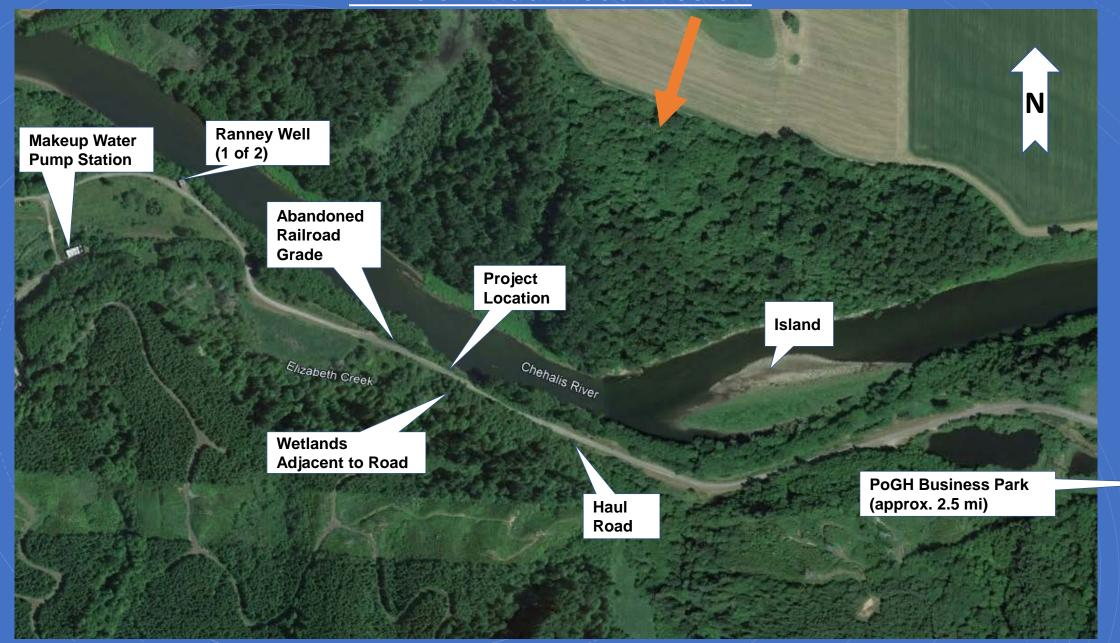
#### Chehalis RM 13-20 Landowner Map




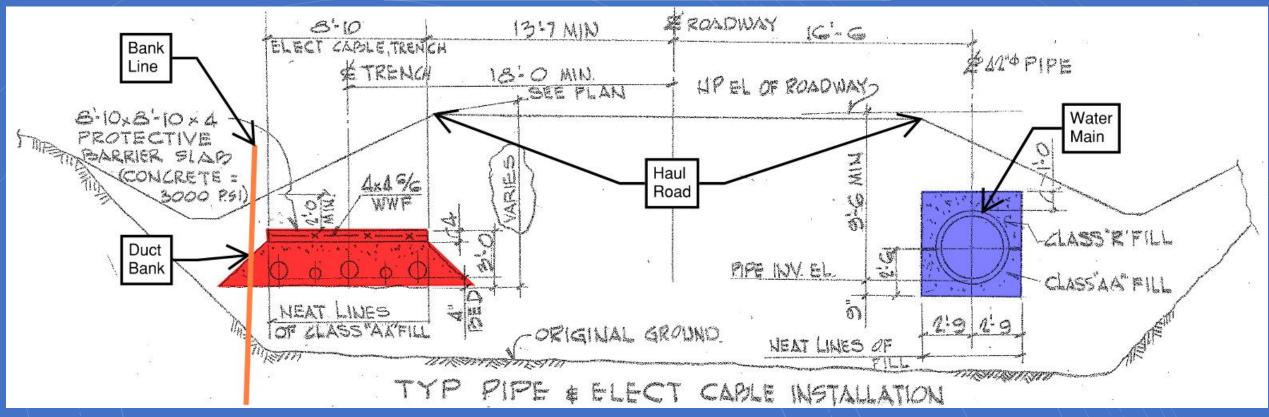
## 1. Reach (cont.)



# 2. PoGH Haul Road Erosion









#### 2021:

✓ 84% of power generated by Grays Harbor Energy was sold in Washington

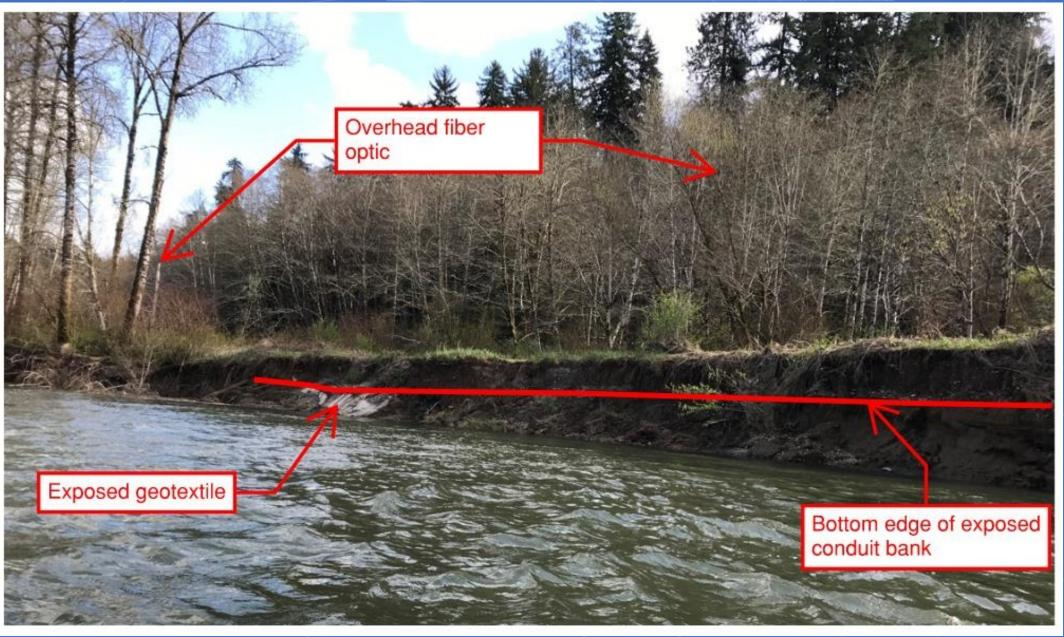






4 mos.

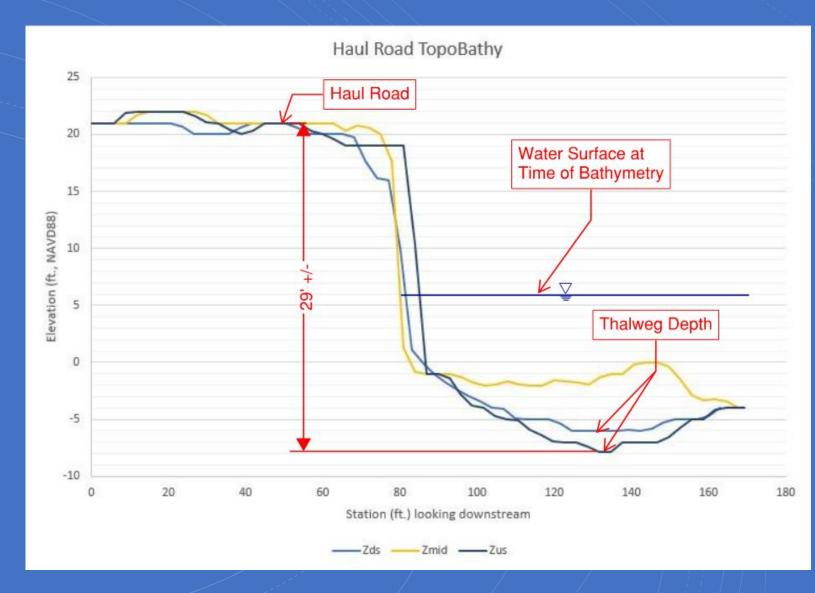
11/2/21 2/3/22 3/9/22

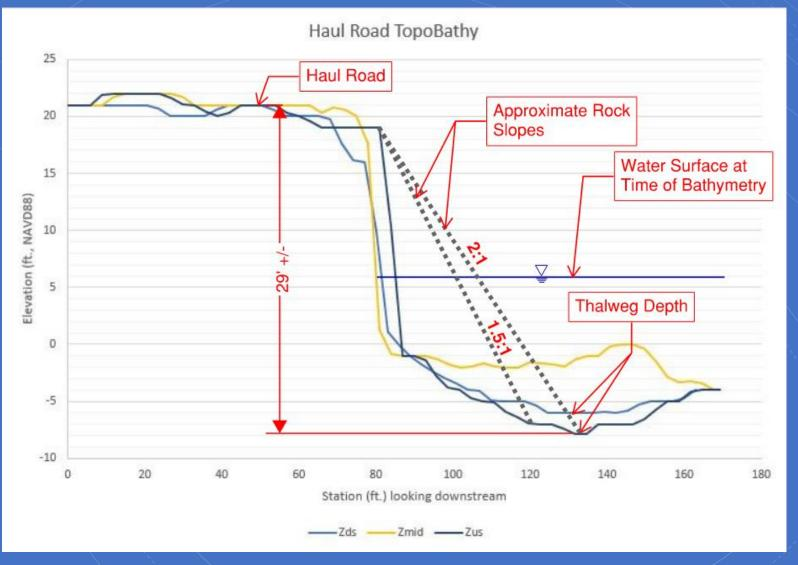


4/2/2022



- ✓ Alarming erosion progression
- ✓ Substantial infrastructure threat
- ✓ Deep water, precipitous bank
- ✓ Very limited working space (~40′)
- ✓ Engineering, permitting, timeframe, funding challenges





- ✓ <u>Proposed</u> solution:
  - o Rock armoring
  - o <u>Mitigate at reach-scale</u>
- ✓ Next steps:
  - o Further agency input
  - o Geotech, regulatory jurisdiction
  - o Refine solution/design
  - o Complete permitting
  - o Secure funding partners
- ✓ Key considerations:
  - o Need to act before flood season
  - o Material availability
  - o Constructability
  - o Permitability
  - o Cost

#### Project options considered:

- ✓ Road and utility relocation
- ✓ Sheet piling
- ✓ Log structures
- ✓ Do nothing



#### 3. Proposal & Funding Request

#### Reach Analysis & Investment Plan



Cost (approx.) --> \$ 200,000

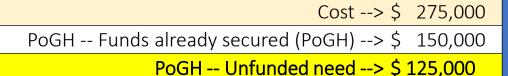
GHCD -- Funds already secured (OCB Erosion Pilot) --> \$ 60,000

GHCD -- Unfunded need (approx.) --> \$ 140,000

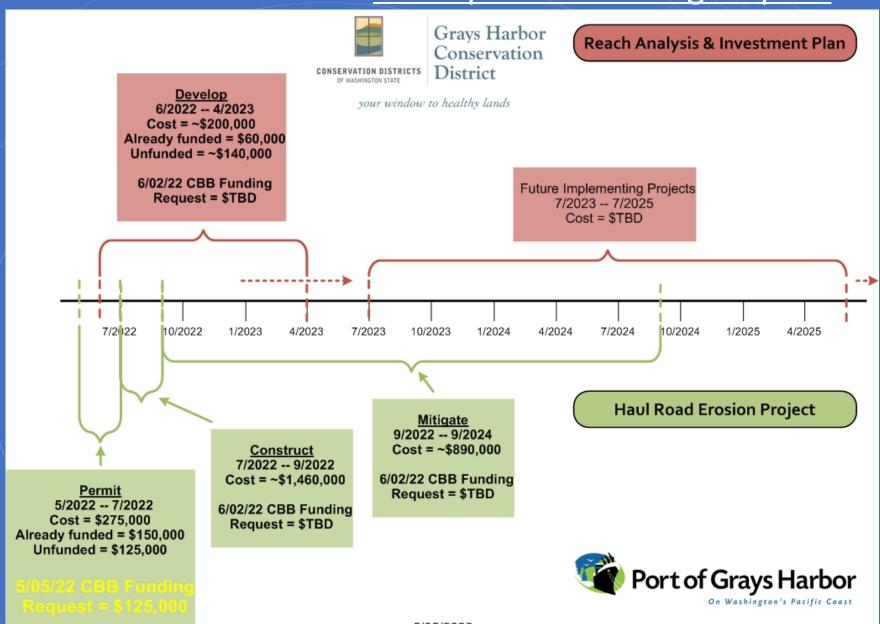
- ✓ GHCD begin immediately (with \$60,000 from OCB)
- ✓ Build off work done through ASRP
- ✓ Involve stakeholders
- ✓ Develop a shared vision that integrates flood, fish, erosion solutions
- ✓ Leverage partnerships and funding sources
- $\checkmark$  Return to CBB 6/02/2022 to address  $^{\sim}$ \$140,000 unfunded need
- ✓ Does CBB support this proposal?

#### **Haul Road Erosion Project**

- ✓ PoGH refine proposed project
- ✓ Complete permitting
- ✓ Secure funding partners
- ✓ Return to CBB 6/02/2022 to address final construction, mitigation costs
- ✓ Does CBB support this proposal?



#### 3. Proposal & Funding Request

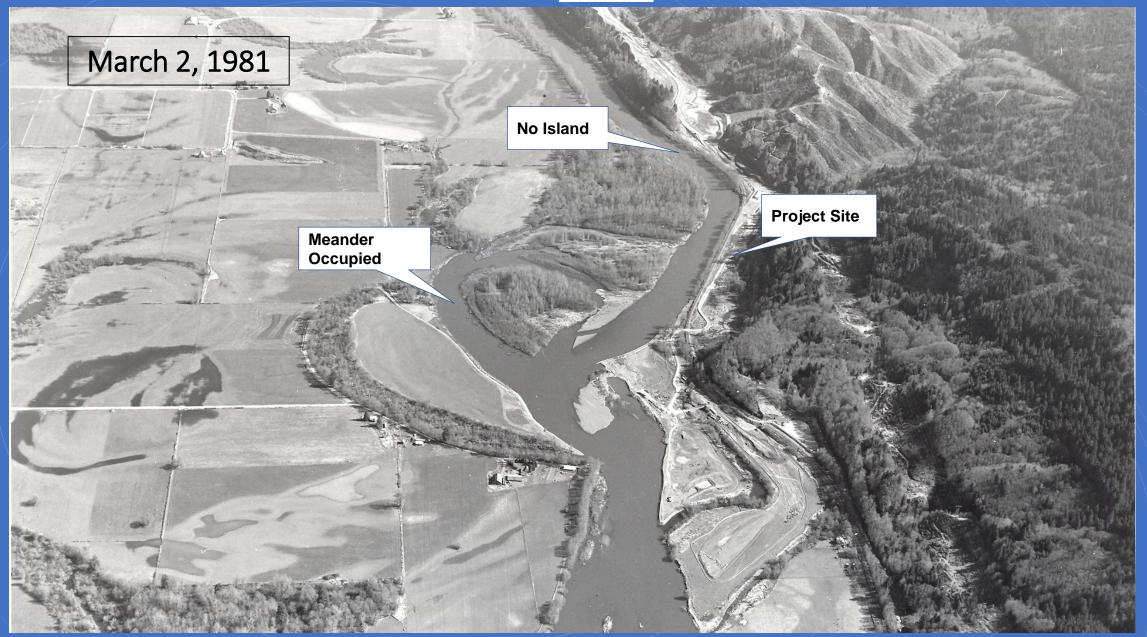


Does CBB support this proposal?


# 4. Discussion

Solving today's habitat, infrastructure, and farmland threats through tomorrow's opportunities.

# **EXTRA**



## **EXTRA**



https://www.ezview.wa.gov/DesktopModules/Documents2/View.aspx?tabID=37263&alias=1973&mid=69455&ltemID=7087