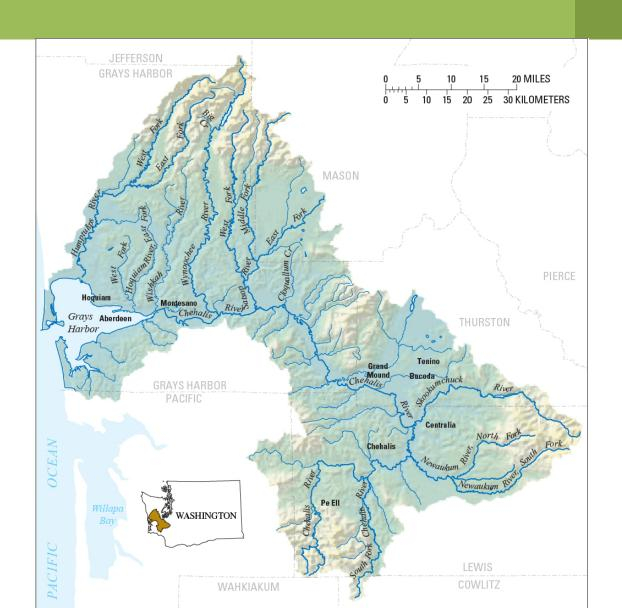


The Chehalis Basin




A Fertile & Bucolic Region ...



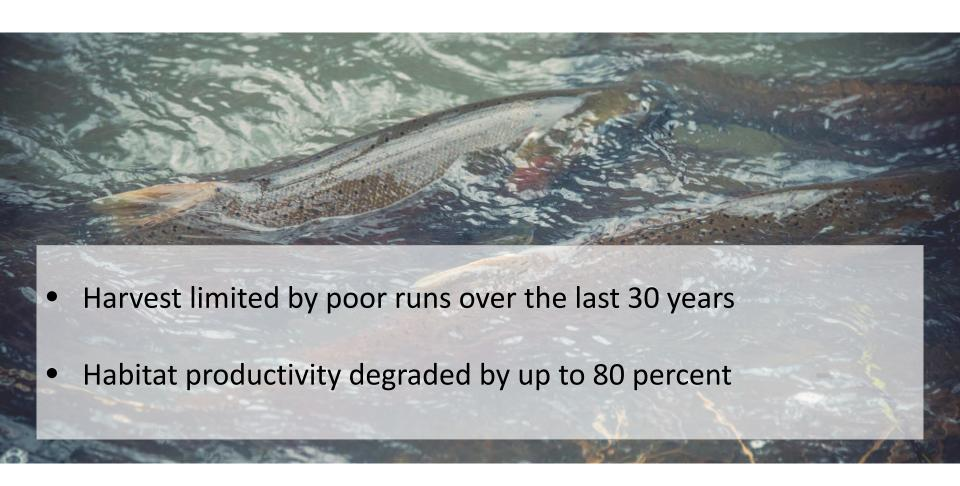
... With Extreme Flooding



An Abundant River Basin...



Aquatic Species are Struggling



The Basin's Foundation



OCB MISSION

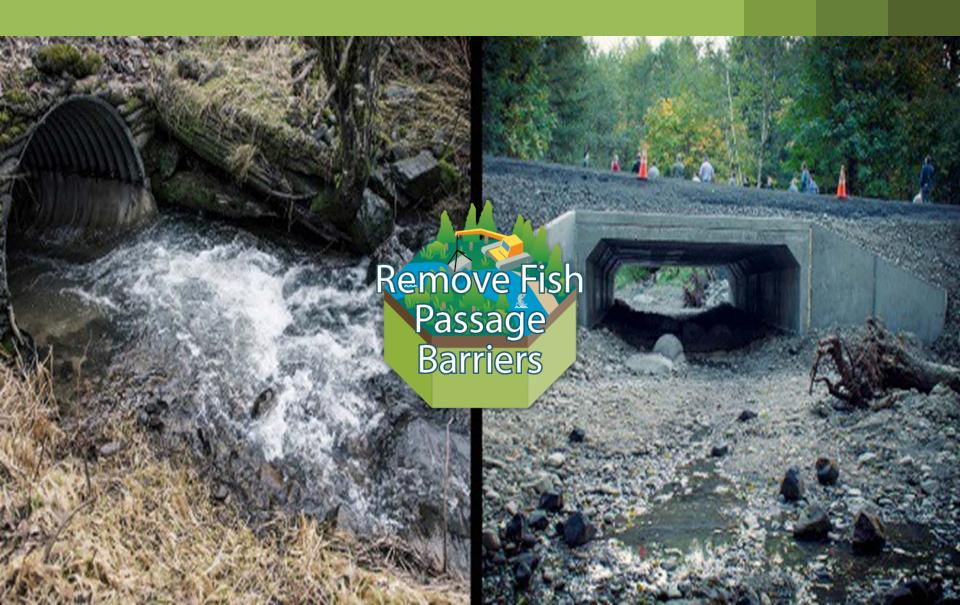
To aggressively pursue an integrated strategy & funding for:

- long-term flood damage reduction
- aquatic species restoration

Our Mission in Action



Correcting Fish Barriers




Habitat Protection & Restoration



Uplands & Floodplains





Our Mission in Action



Floodproofing & Farm Pads









Local Projects & Land Use





Cities & Counties



Our Mission in Action



Large-Scale Actions & Proposals



Aberdeen/Hoquiam
North Shore Levee





Chehalis/Centralia
Airport Levee

Large-Scale Actions & Proposals

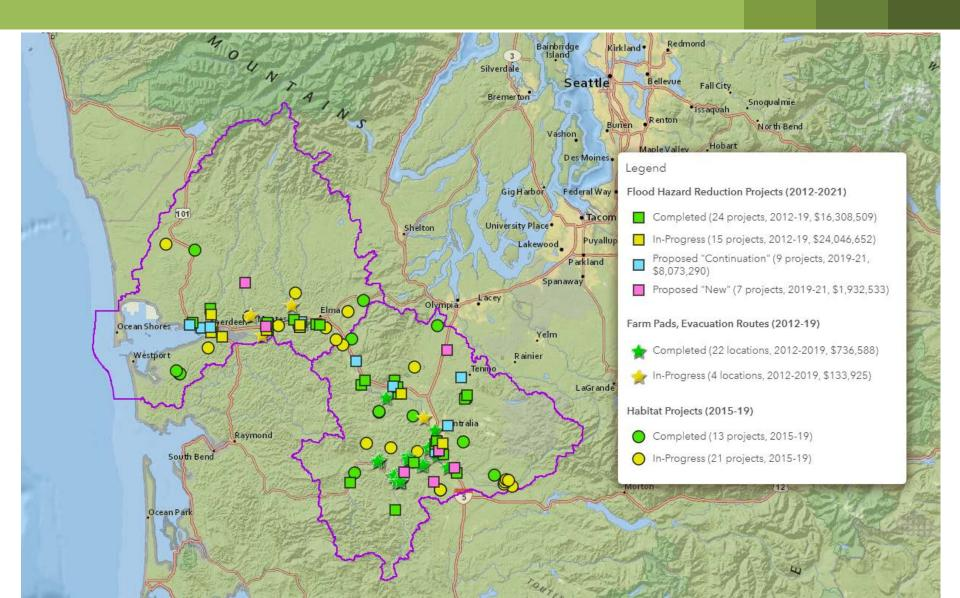




Large-Scale, cont.



Accomplishments So Far



Accomplishments So Far



34 Fish Barrier Removal Projects



26 Farm Pads



55 Local Flood Damage Reduction Projects



2017-19 Work Plan

On-the-ground work to be accomplished this biennium:



17 new projects to open 32.5 more miles



Design of 5 mile+ long reaches for construction in 2020



Construction of current list + ranking of 17 new projects



Construction of up to 5 more priority pads

2017-19 Work Plan, cont...

Long-Term Strategy Activities this biennium:





Final design of North Shore Levee



Community Flood Assistance
& Resilience Program

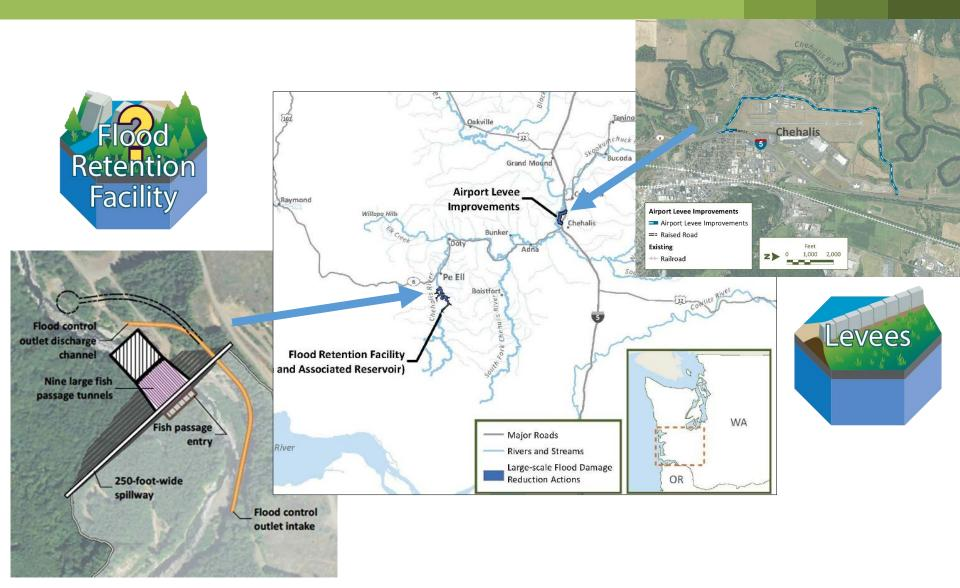


Final report on RFP feasibility

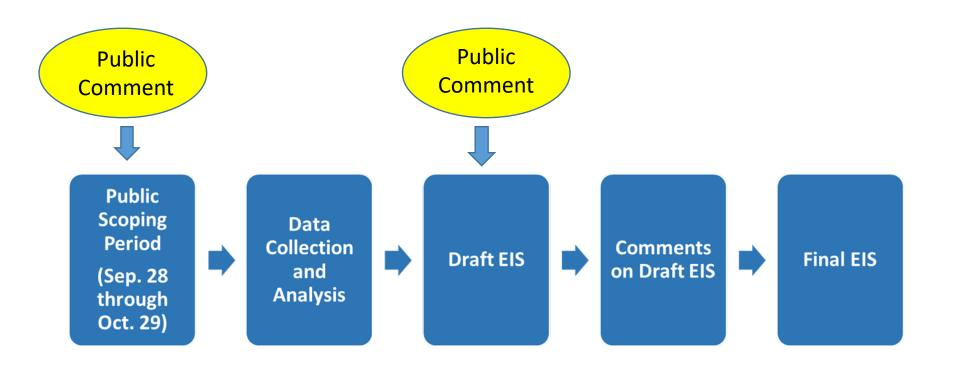


SEPA/NEPA EIS scoping & technical studies

FCZD Project Proposal



Flood Retention Facility & Airport Levee SEPA/NEPA EIS Process



Public Meetings:

October 16, 5 - 8 pm at Montesano City Hall October 17, 5 - 8 pm at Centralia College

Integrated Strategy



A Safe, Resilient & Prosperous Region



THANK YOU!!!

