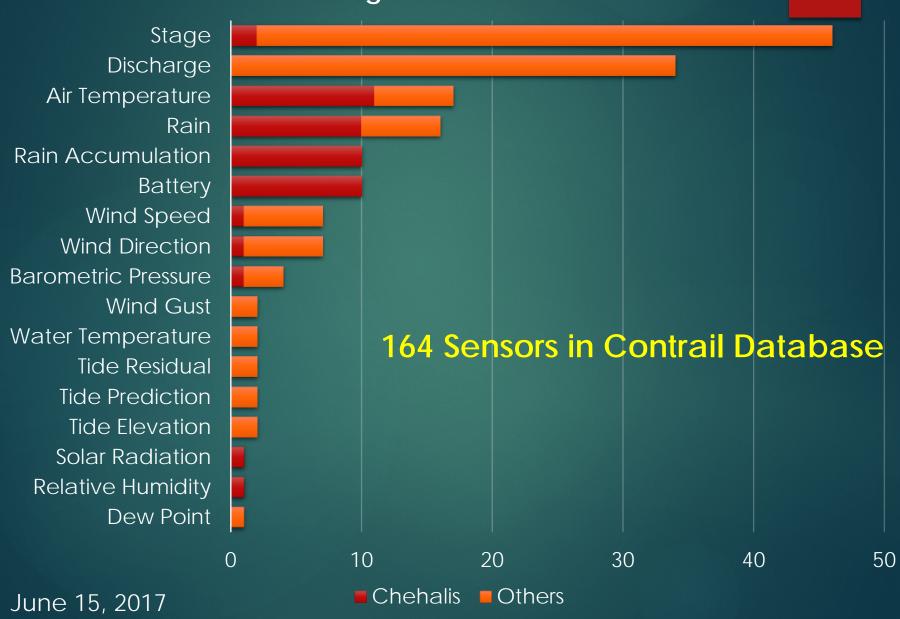
Chehalis River Basin Gage Inventory Update

DAVID C. CURTIS, PH.D. WEST CONSULTANTS
JUNE 15, 2017

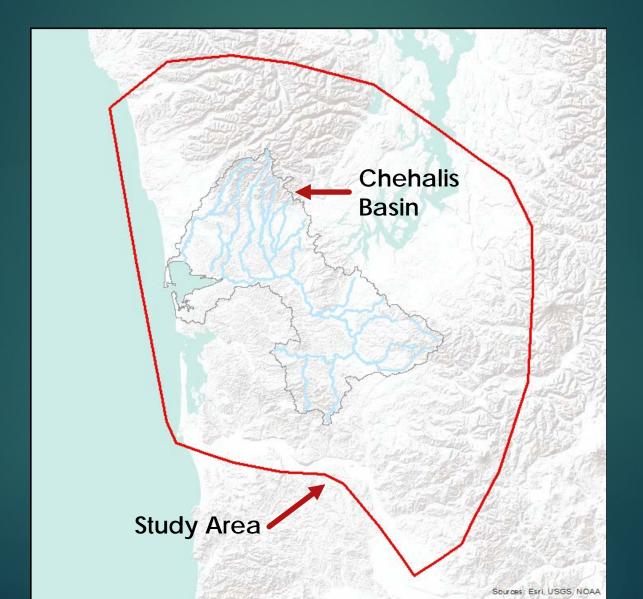
Gage/Sensor Network Study

- Network review/inventory
 - Assess current state of the network
 - Identify gaps in monitoring and communication
 - Identify unmet gage needs
 - Develop master gage and network strategic plan
- Common gage datum
 - Identify key audiences affected by potential change
 - Develop an outreach and education approach
- NWS gages
 - Identify steps to transition NWS gages to USGS
 - Evaluate rating curves

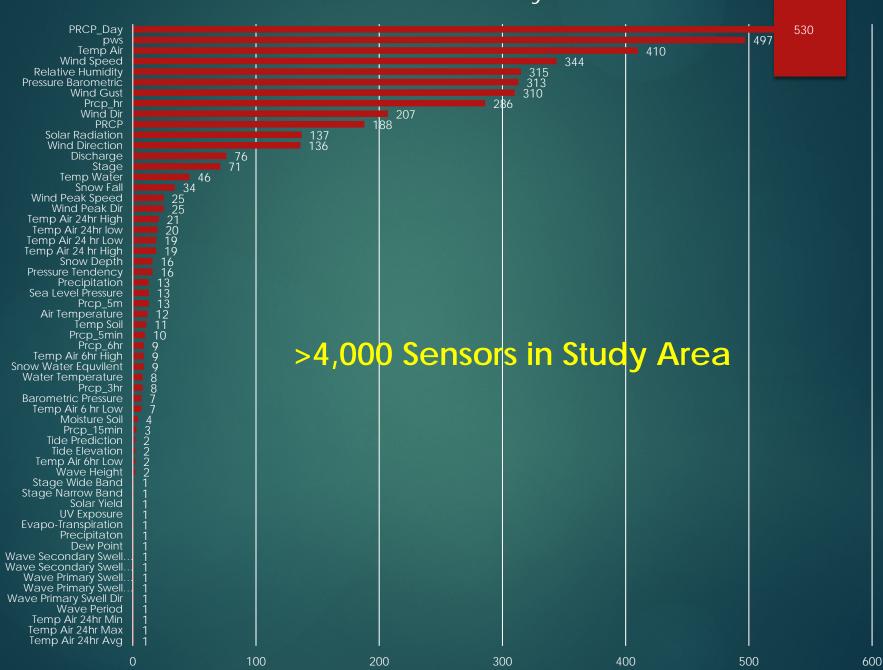




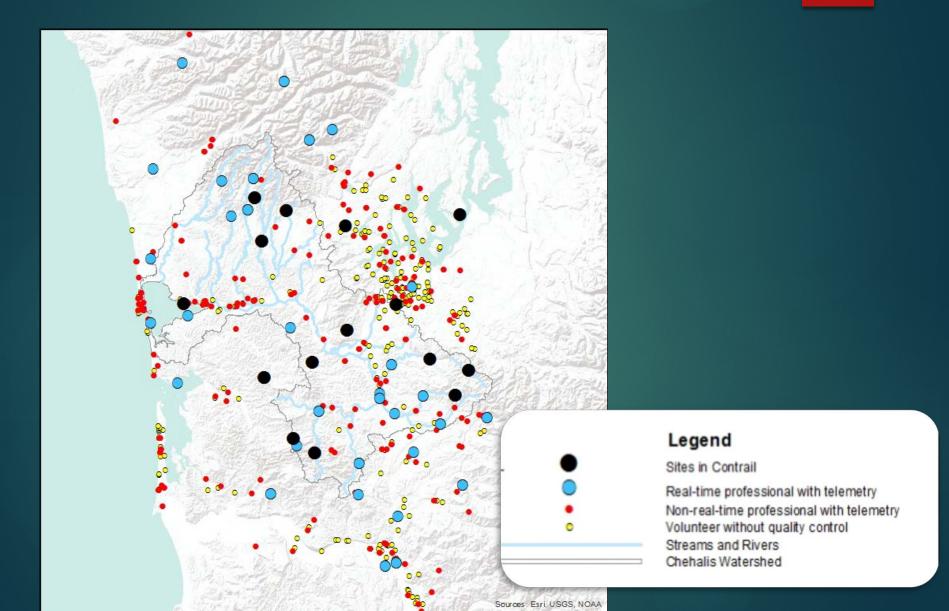
Study Area



Sensor Inventory



Available Sensors



Gage Datum

3

Option Number	Name	Description
1	Partial Conversion	Convert vertical datum at gages to NAVD 88. All stream gage datums would be referenced to one datum. Water levels would continue to be displayed in arbitrary or NGVD 29 datum. All associated alarms and flood stage information is not affected.
2	Full Conversion	Convert vertical datum at gages to NAVD 88. All stream gage datums would be referenced to one datum. Water levels would be referenced to NAVD 88 and displayed in NAVD 88 elevations. All associated alarms and flood stage information is affected.

Status Quo

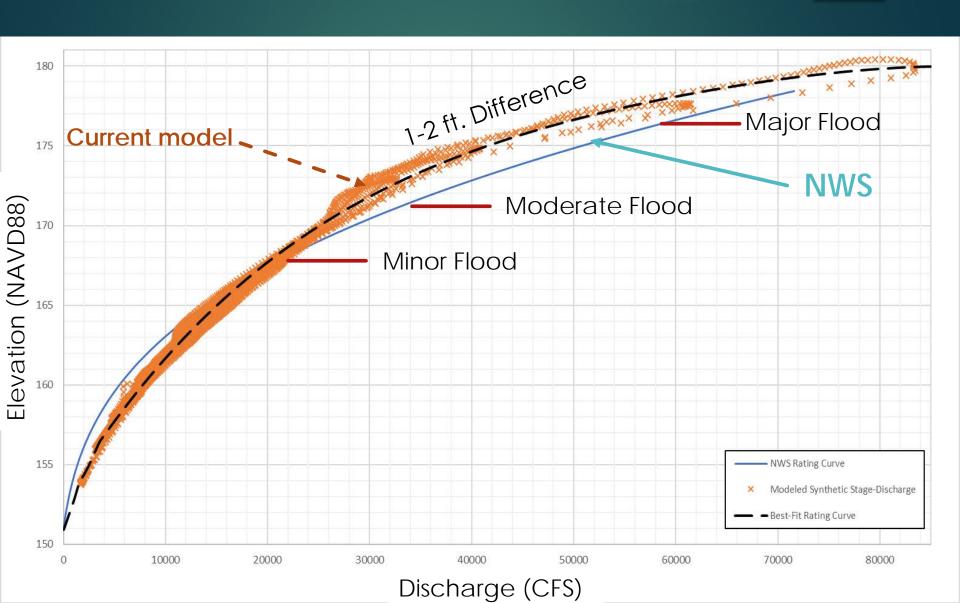
Option three no conversion. Gages remain

flood stage information is not affected.

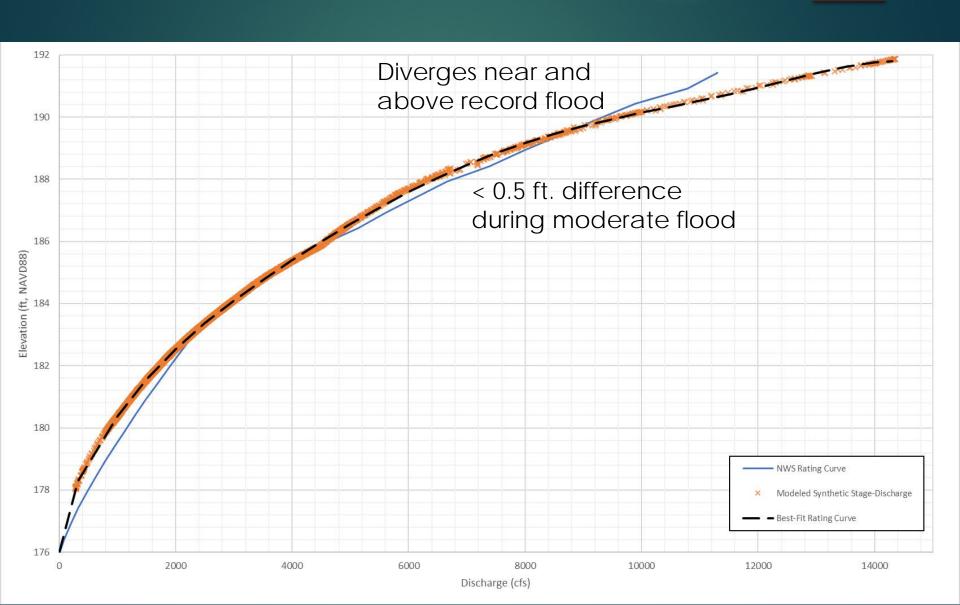
referenced to current datum. Displayed water

levels are not affected. All associated alarms and

NWS Rating Curve Chehalis Near Centralia



NWS Rating Curve Skookumchuck at Centralia



Preliminary (Very) Conclusions

- More automated gages available
 - >4000 hydrometeorological sensors
 - Additional gages needed????
 - Leverage radar
 - Investigating Contrail upgrade
- Gage datum
 - Partial conversion
- ▶ NWS rating curve
 - Chehalis River at Centralia
 - Skookumchuck at Centralia