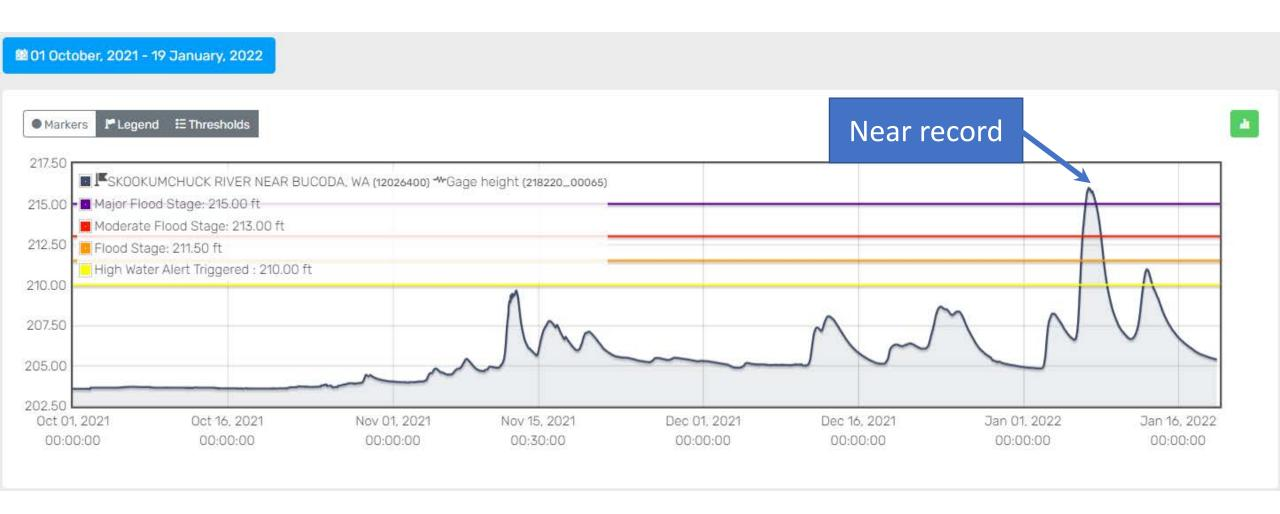




Newuakum River near Chehalis



Skookumchuck River at Near Bucoda



Chehalis River at Porter

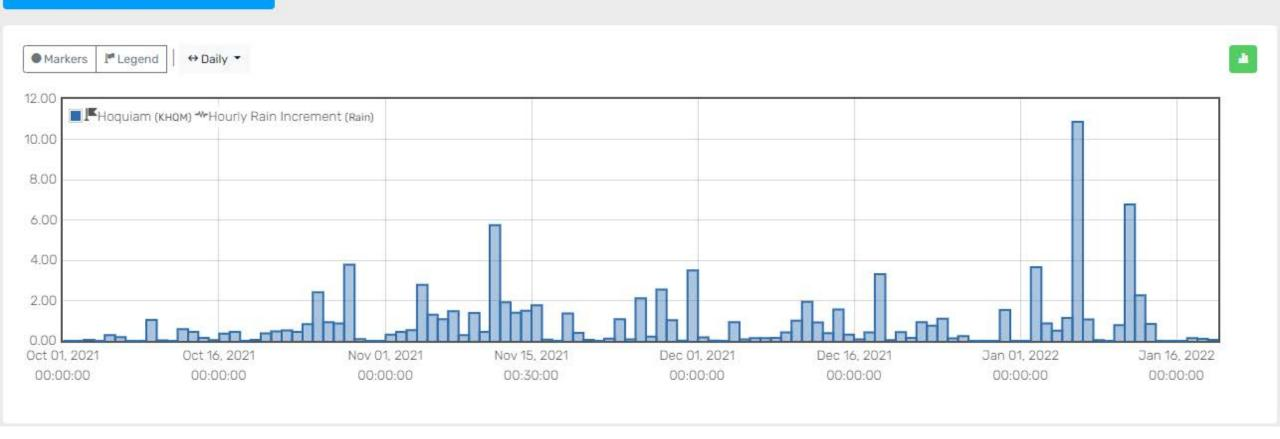






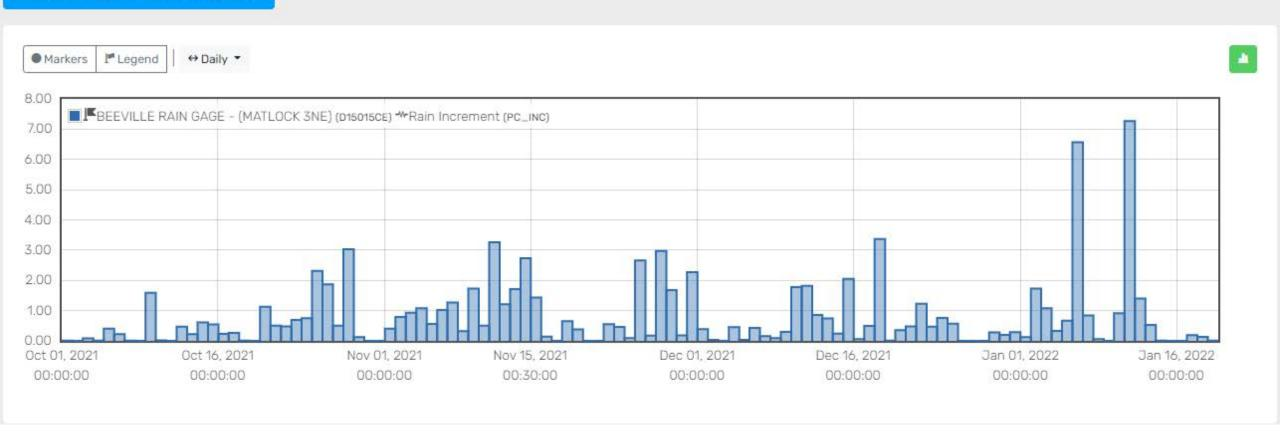
Hoquiam Rain - 95.42 inches

🟙 01 October, 2021 - 19 January, 2022



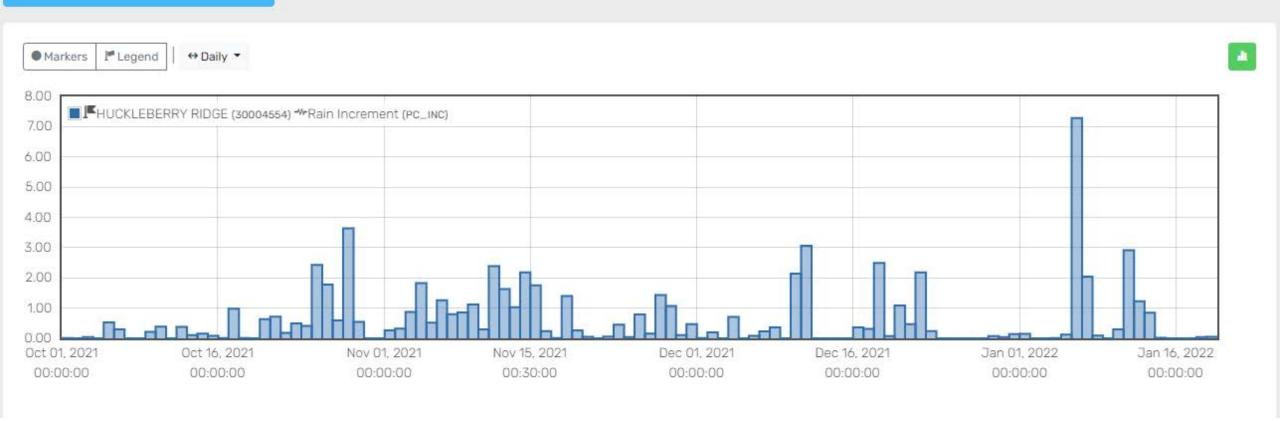
Beeville Rain - 86.98 inches

🟙 01 October, 2021 - 19 January, 2022



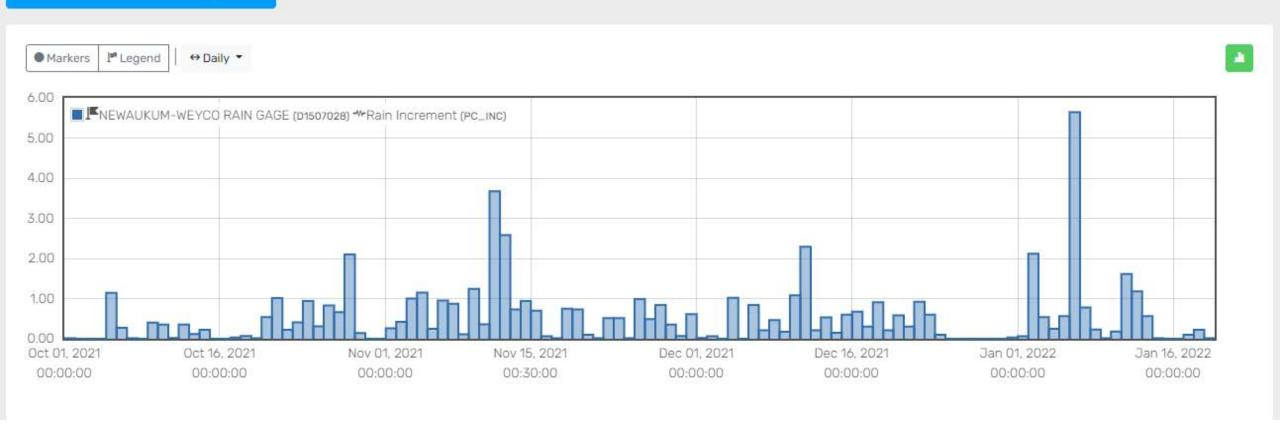
Huckleberry Ridge Rain - 67.62 inches

🗯 01 October, 2021 - 19 January, 2022



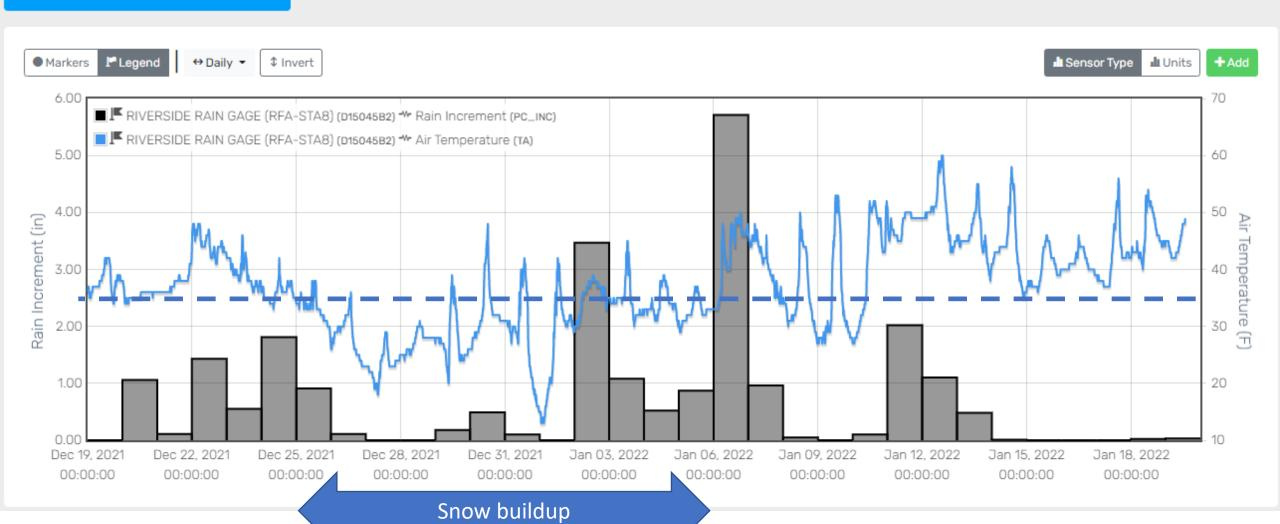
Newaukum - Weyco Rain - 57.75 inches

🛍 01 October, 2021 - 19 January, 2022



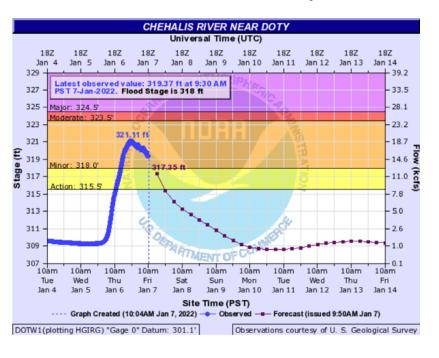
Riverside Rain and Temperature

🟙 19 December, 2021 - 19 January, 2022

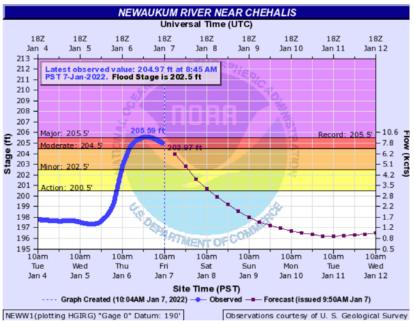


NWS Forecasts

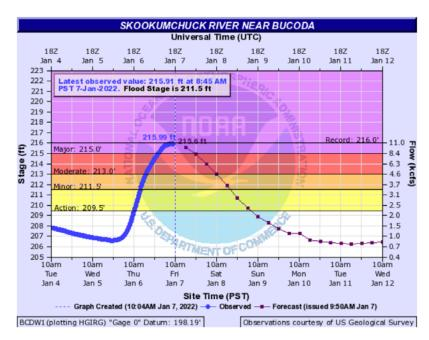
Chehalis at Doty

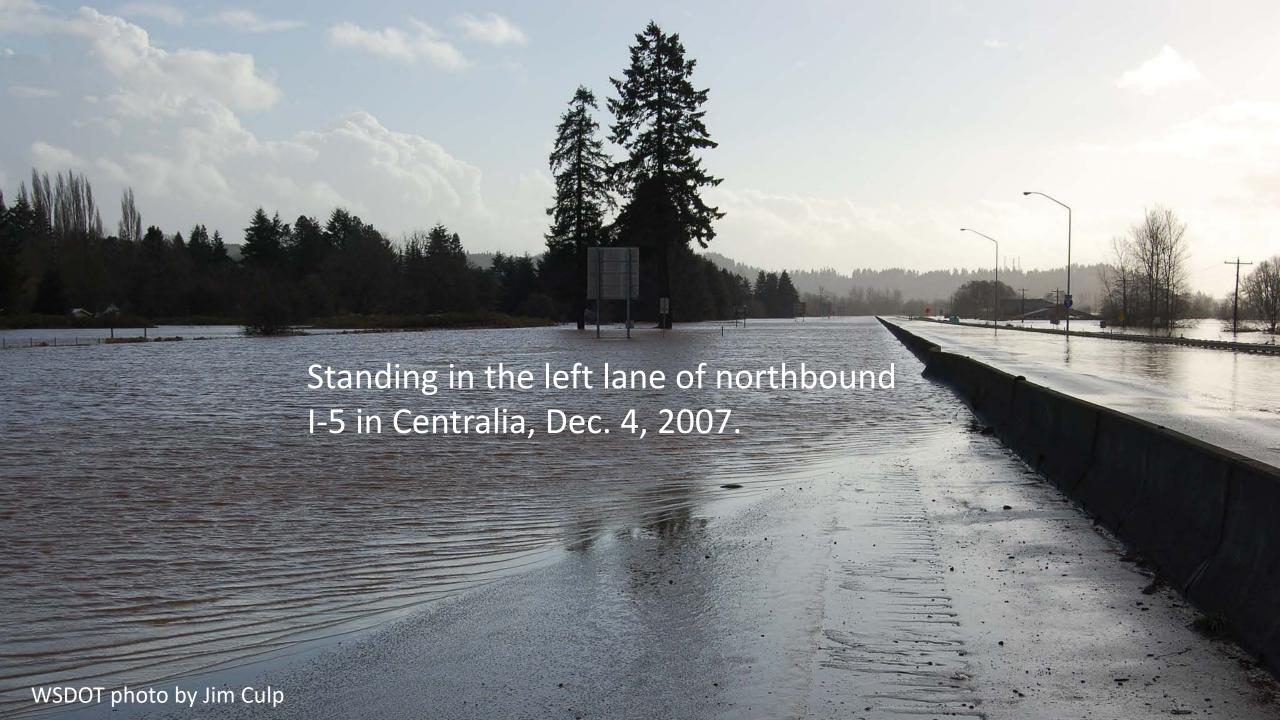


Newaukum near Chehalis



Skookumchuck near Bucoda

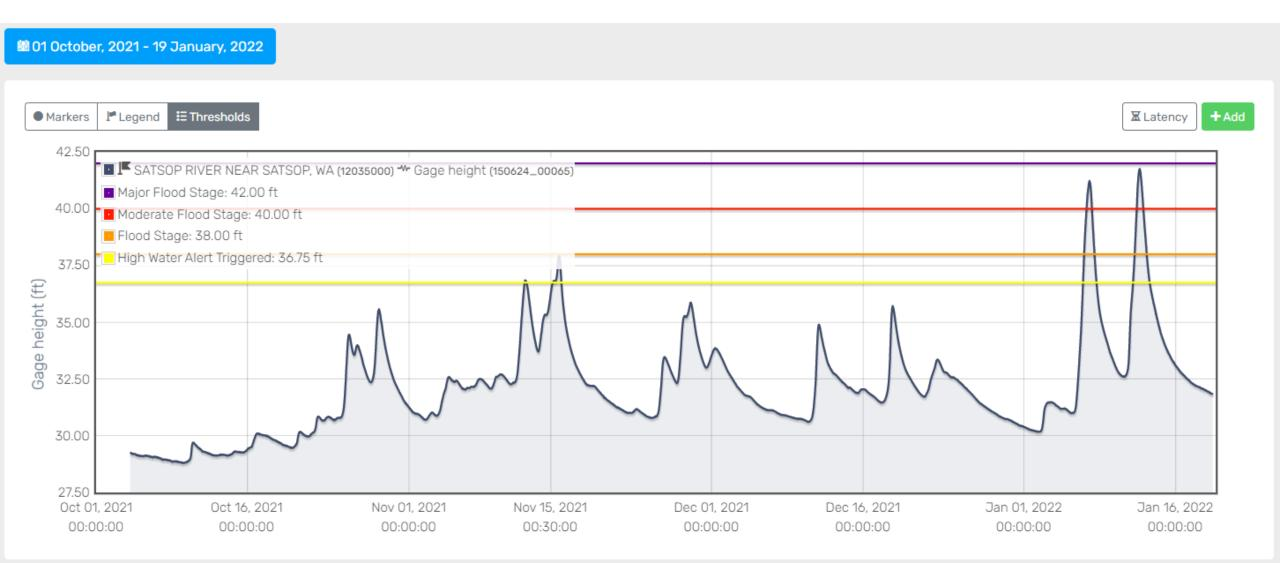








Satsop River near Satsop

























Sign up for 2021-22 High Water ALERTs

Flood season is here. The Chehalis River Basin Flood Warning System (www.chehalisriverflood.com) is a tool to help you be aware, be prepared. The Chehalis River Basin Flood Authority calls your attention to the following opportunity:

• Sign-Up Now To Receive 2021/22 Email High Water Alerts -- The Chehalis River Basin Flood Warning System has the capability to send email alerts to anyone interested in receiving notification about rising river levels from key river gages in the Chehalis Basin. To sign-up for email alerts for the 2021/22 flood season please follow the directions here. Comments or questions can be directed to Scott Boettcher, Chehalis River Basin Flood Authority, 360/480-6600, scottb@sbgh-partners.com.

11/23/2021 16:48:01



Seasonal Outlook for Temperature and Precipitation

Check out the latest outlook from the NWS Climate Prediction Center. Chances are that above average precipitation and below average temperature may be in store for western Washington. Click HERE for additional information.

01/15/2022 17:29:42









Rainfall Forecast





Flood Maps

USGS Gages





Plot Gage Data

Gage Data Maps

Landslide

Weather Forecast



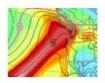
Radar Rainfall



Road Conditions

River Forecast







Atmospheric Rivers

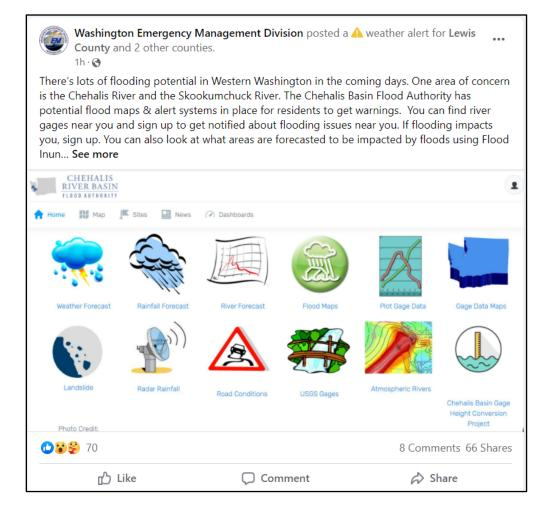
Chehalis Basin Gage Height Conversion Project

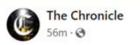
Photo Credit: www.chehalisbasinstrat egy.com

Chehalis River Basin Flood Authority Website

- Website
 - 25,000 User logins Jan 1-10
- Inundation Maps
 - 73,000 hits Jan 6-7
- Third party posts
 - The Chronicle
 - WA Emergency Management

3rd Party Posts



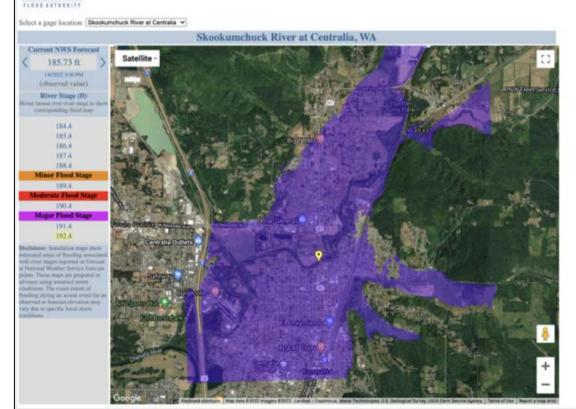


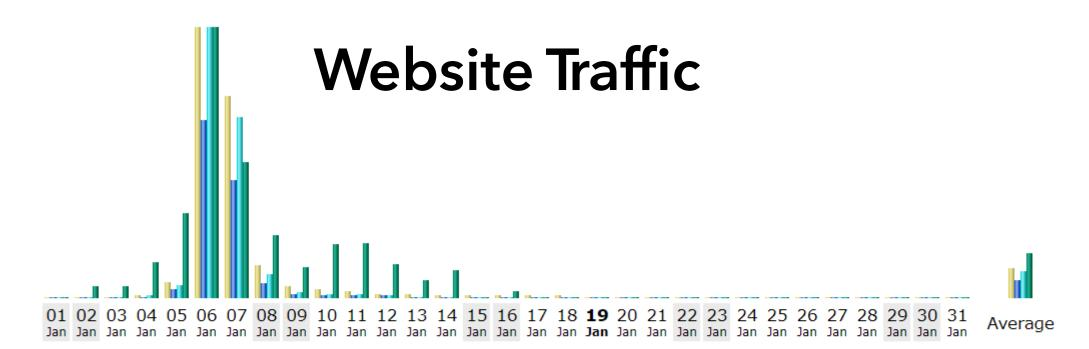
If you're trying to decide to stay or go, this tool might be able to help inform your decision. The image below reflects the best projection as to what areas will be flooded if the Skookumchuck River at Centralia reaches 192.4 feet. It is projected to reach 193.1 feet.

Check out predictions in this Chehalis River Basin Flood Authority online tool here: http://chehalisriverflood.org/

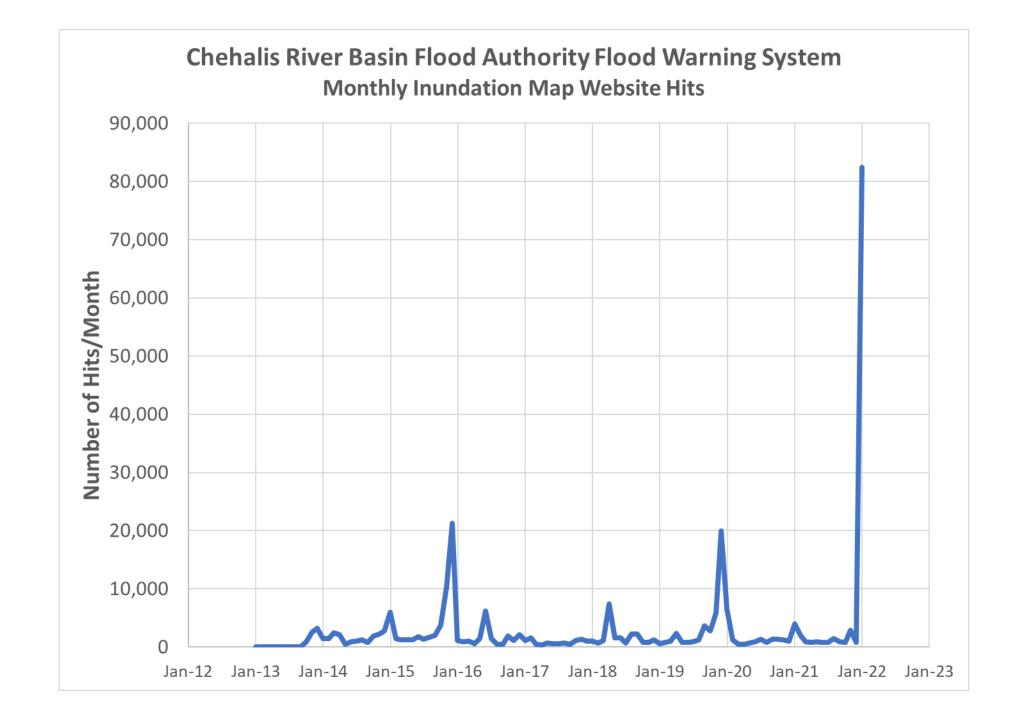
Disclaimer from the site: Inundation maps show estimated areas of flooding associated with river stages reported or forecast at National Weather Service forecast points. These maps are prepared in advance using assumed storm conditions. The exact extent of flooding during an actual event for an observed or forecast elevation may vary due to specific local storm conditions.

Flood Inundation Maps



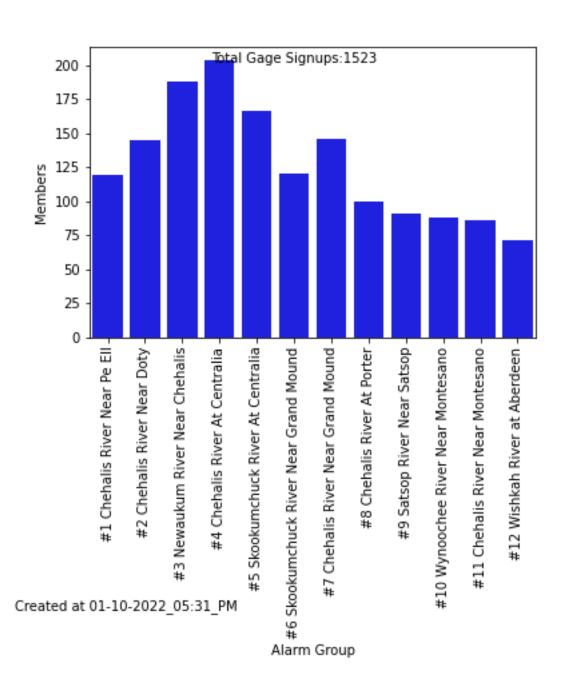


	Day	Number of visits	Pages	Hits	Bandwidth	
	01 Jan 2022	12	18	20	1.79 MB	
	02 Jan 2022	23	69	116	31.39 MB	
	03 Jan 2022	32	97	138	31.88 MB	
	04 Jan 2022	56	203	355	98.69 MB	
	05 Jan 2022	356	1,338	2,111	237.06 MB	
	06 Jan 2022	6,090	29,057	44,094	758.75 MB	
	07 Jan 2022	4,538	19,214	29,426	382.12 MB	
	08 Jan 2022	738	2,377	3,690	174.84 MB	
	09 Jan 2022	261	613	960	84.44 MB	
	10 Jan 2022	178	412	649	147.73 MB	



High Water Alerts

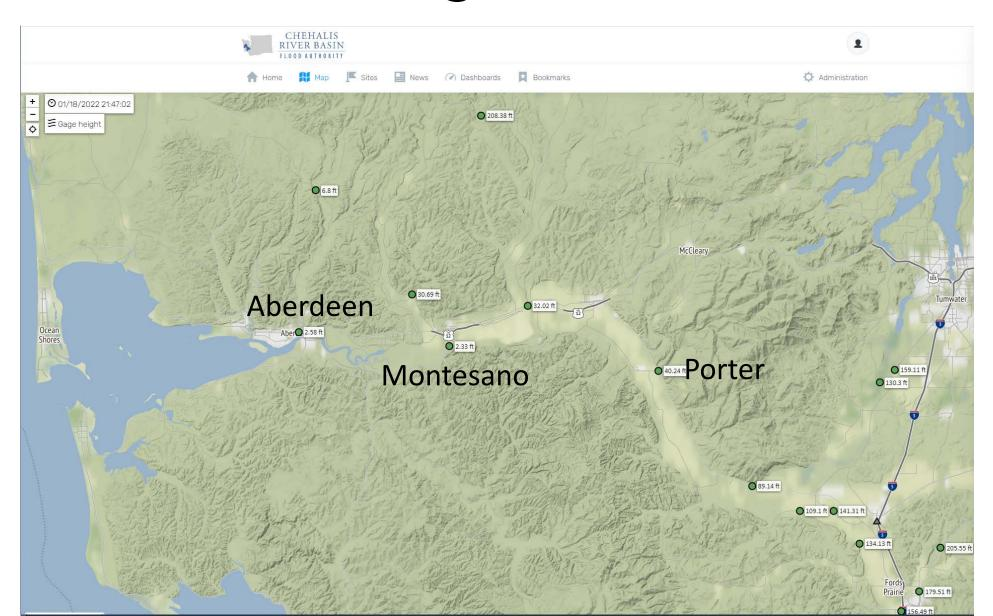
• 130 since Nov 23, 2021







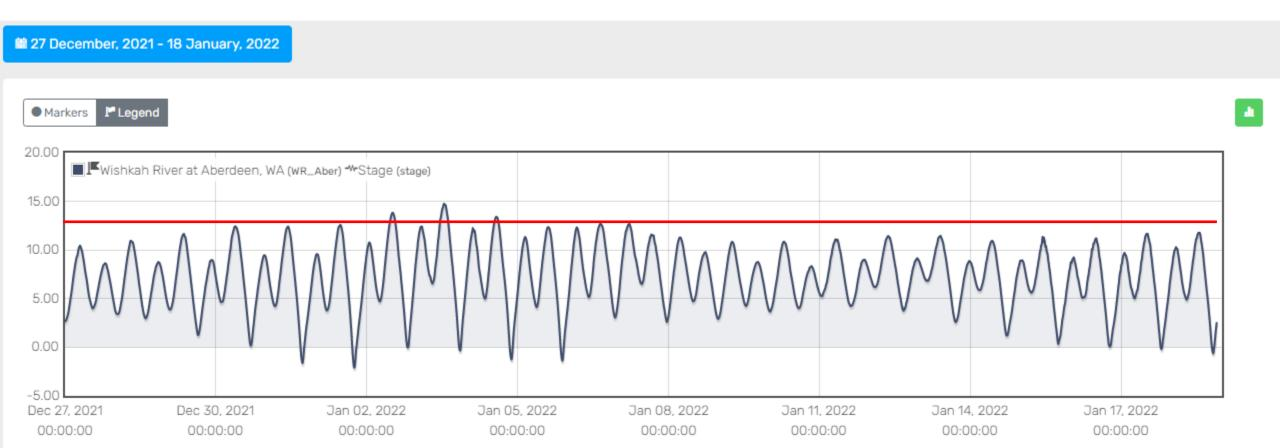
Improved Forecasting - Lower Chehalis River



Improved Forecasting - Lower Chehalis River



Wishkah River at Aberdeen





30 Day Rainfall CHEHALIS RIVER BASIN FLOOD AUTHORITY



