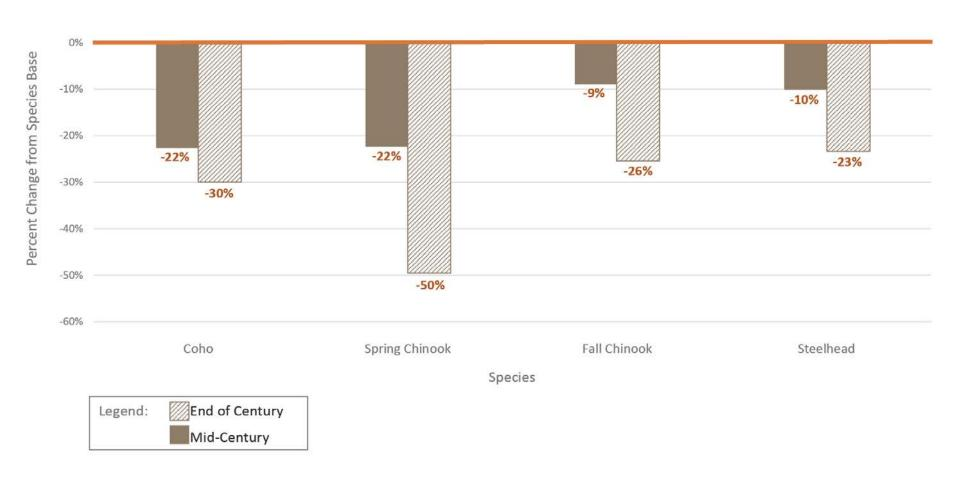
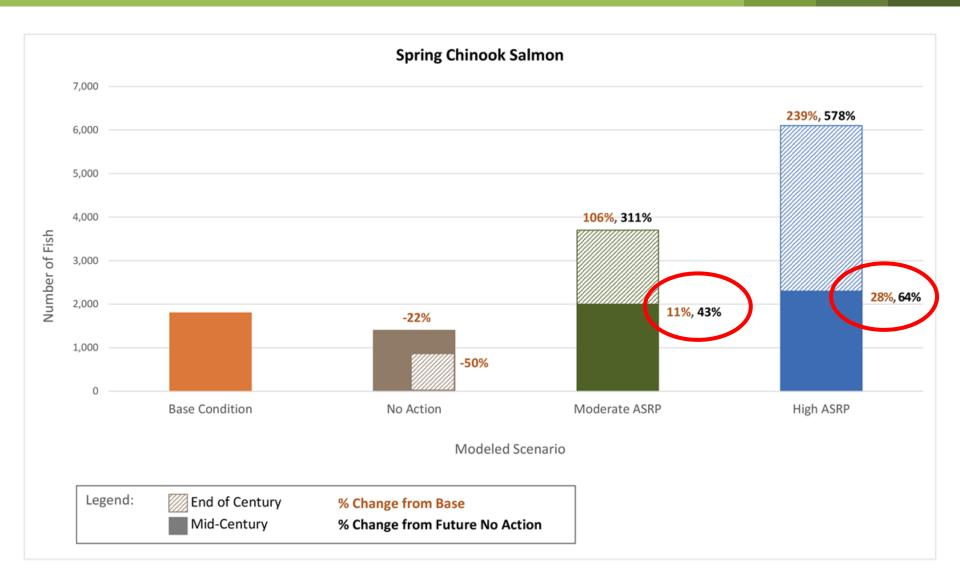


Expected Outcomes - Future No Action



Expected Outcomes – Spring Chinook

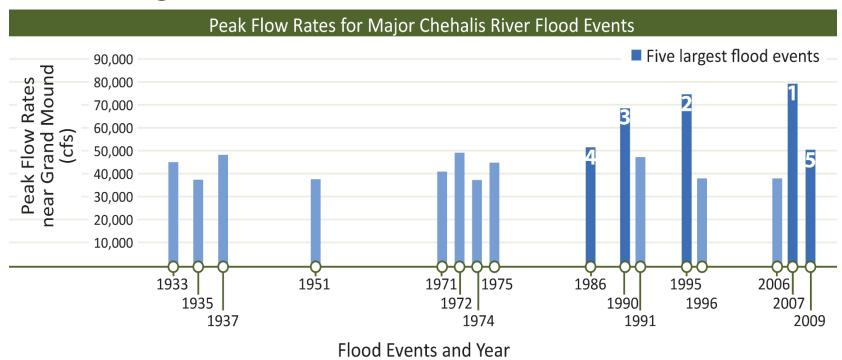


Extreme Flooding



The Floods Are Getting Worse

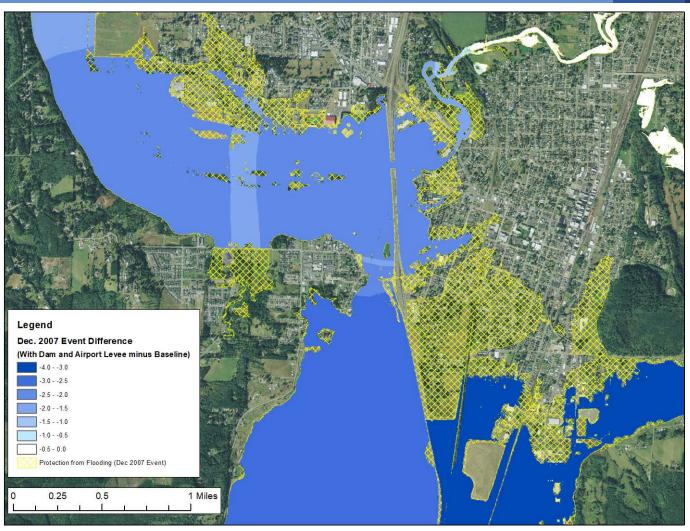
- I-5 closed in 1990, 1996, 2007, 2009
- Five largest flood events occurred since 1986



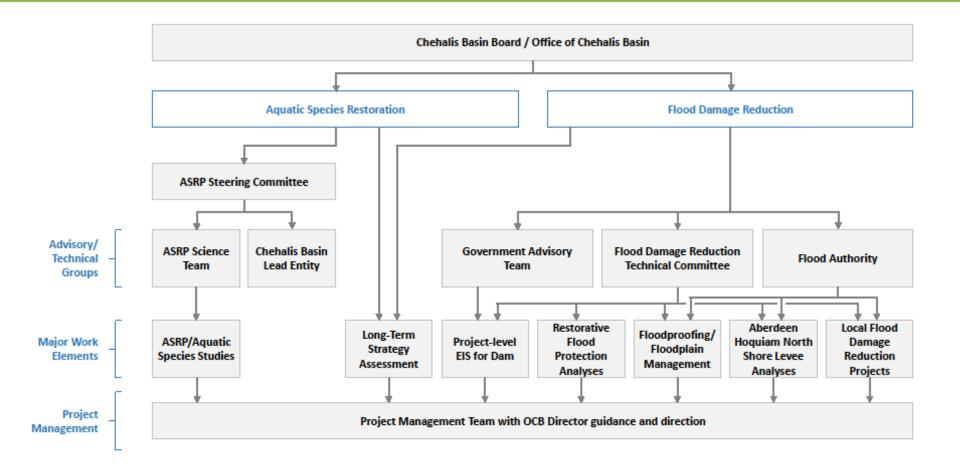
No Action Results

- \$3.5 Billion damage over 100 years under current conditions, and potentially additional \$1 billion in Aberdeen from coastal flooding
- Extreme floods more frequent and larger causing greater damage
- Loss of aquatic species
- Potential listing under Endangered Species Act

Difference in Flood Depths




DRAFT (6/23/17): Chehalis Basin Strategy 2017-2019 Organizational Structure



8

Chehalis Basin Board - 2017-2019 Biennium Road Map (DRAFT 11/30/2017)



9

What's Coming Up?

- Finalize ASRP Aquatic Species Recovery Plan
- Permitting Process for Dam
 - O NEPA SEPA
- Aberdeen-Hoquiam North Shore Levee
- Newaukum evaluation
- Local Projects
- Land Use local decisions
- Final Decisions 2019-2020



info@chehalisbasinstrategy.com www.chehalisbasinstrategy.com