

JANUARY 6-9 2022 FLOOD EVENT

SNOW/RAIN

- 8 -11 INCHES OF SNOW DECEMBER 26TH & 27TH 2021
- 4.25 INCHES OF RAIN JANUARY $2^{ND} 7^{TH}$ 2022
 - JAN. 2 .74 INCHES
 - JAN. 3 .50 INCHES
 - JAN. 4 .13 INCHES
 - JAN. 5 .67 INCHES
 - JAN. 6 1.94 INCHES
 - JAN. 7 .27 INCHES

EOC ACTIVATION


- DECLARATION OF EMERGENCY
- > OPENING THE EOC
- ➢ COMING TOGETHER TO RUN THE EOC
 - RIVERSIDE FIRE AUTHORITY (RFA)
 - > FINANCE
 - HUMAN RESOURCE'S
 - > ARIES
 - > VOLUNTEERS
 - LEWIS COUNTY DEPARTMENT OF EMERGENCY MANAGEMENT (DEM)




CHINA CREEK


- PROJECTED
- ACTUAL
- RECORD


NO INFORMATION AVAILABLE

















ROAD CLOSURES

- MAIN STREET
- NUMEROUS SIDE STREETS

SKOOKUMCHUCK RIVER

- PROJECTED 193.41
- ACTUAL 190.18
- RECORD 191.0









RIVERSIDE PARK DAMAGE











BORST PARK DAMAGE
























ROAD CLOSURES

- MAIN ARTERIALS
- NUMEROUS SIDE STREETS
- NO ACCESS NORTH TO SOUTH, EXCEPT I-5

HIGHWATER RESCUE VEHICLES











- CENTRALIA OFFICERS 6
 - SWIFT WATER RESCUES 2
- ≻ RFA 4

THESE NUMBERS DO NOT INCLUDE EVACUATING PEOPLE FROM HOMES AND MOTELS

CHEHALIS RIVER

- PROJECTED 173.34
- ACTUAL 174.91
- RECORD 178.1

WHAT WE LEARNED ?

• NO FLOODS ARE ALIKE

• NEEDS

- BARRICADES, SIGNS, PUMPS
- PICTURES, DESIGNATED PERSON
- ROAD CLOSED ISSUES
- UPDATE EOC EQUIPMENT
- UPFIT HIGH WATER VEHICLES