
Chehalis Basin Strategy: Reducing Flood Damage and Restoring Aquatic Species

Public Presentations

October 1 and 2, 2014



History of Flood Damage



Turner PART Tower Ave. Looking North From MARLE St. MAR 2.1910 March 1910



January 1974



December 1933



November 1990

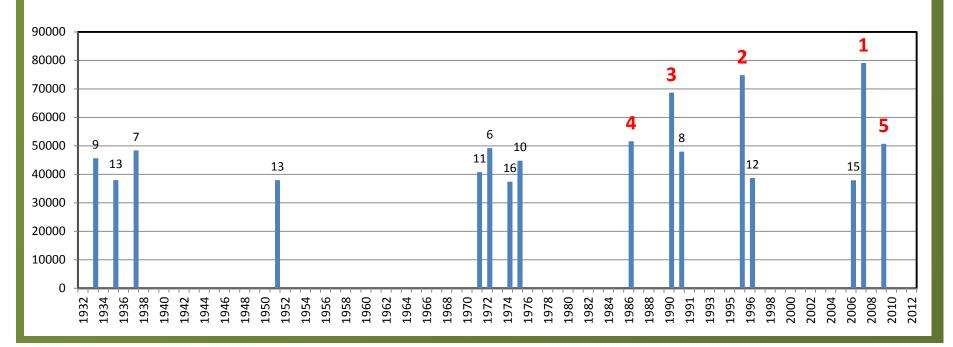
Ranked High-Flow Events:

Chehalis River Flow Rates near Grand Mound (cubic ft./sec.)

Interstate 5 closed 1990, 1996, 2007, 2009

Five largest events have all occurred since 1986 -- Frequent floods are getting worse and damage is increasing . . .

100 year flood estimate increased 33% in last 30 years.



Salmon Declines

• Salmon populations are 15-25% of historic levels.



Upper Chehalis (5/31/2010) JAMES E. WILCOX / WILD GAME FISH CONSERVATION INTERNATIONAL



www.chehalisbasinpartnership.org

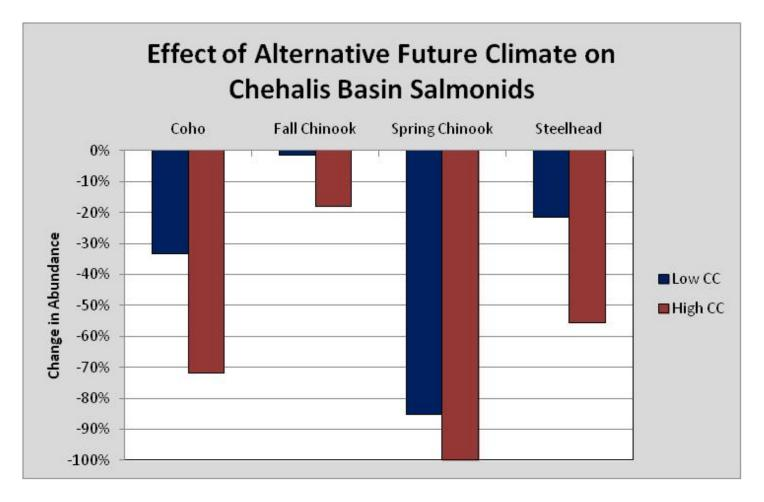
Potential Changes: Flooding and Habitat Degradation

- The amount of climate change is uncertain.
- The predicted change ranges used are an 18 to 90 percent increase in flooding.
- Drier, hotter summers, lower summer flows and higher water temperatures.

Change in 100-year Flows and Water Levels

	Baseline	With 18% Climate Change	With 90% Climate Change
Flow at Grand Mound (cfs)	75,500	91,350	162,900
Water Surface Elevation Upstream of Mellen Street (feet NAVD)	178.1	179.8	184.3

Climate Change



Changing the Long History Political Failure

No action since 1933.
 More than 830 studies.
 Today action is happening . . .





Adna Levee, 2013



Montesano WWTP, 2014



Airport Levee, 2014

Chehalis River Basin Flood Authority

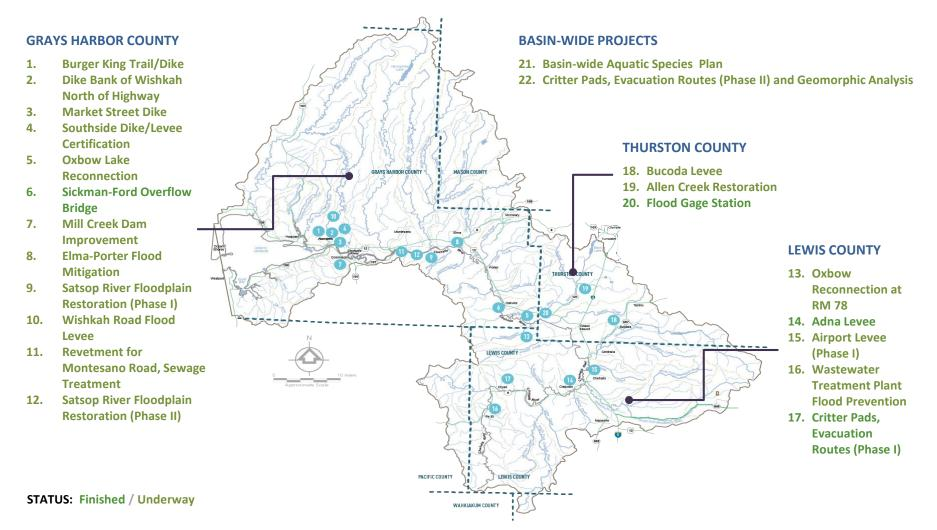
- Grays Harbor County
- City of Aberdeen
- City of Cosmopolis
- City of Montesano
- City of Oakville

- Lewis County
- City of Centralia
- City of Chehalis
- City of Napavine
- Town of Pe Ell

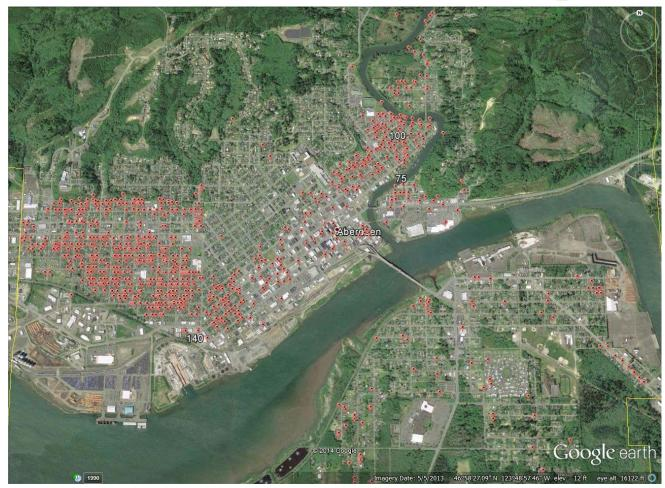
- Thurston County
- Town of Bucoda



Current Projects Underway in the Chehalis Basin



City Properties Participating in FEMA's Flood Insurance Program



Aberdeen Northside Levee




Governor's Chehalis Basin Work Group

- Tasked by Governor to recommend long-term strategy and budget for next biennium to reduce flood damage and enhance aquatic species.
- Recommendations due mid-November.
- Members are:

David Burnett (Chairman Chehalis Tribe).
 Karen Valenzuela (Thurston County Commissioner, Vice-Chair Flood Authority).
 Vickie Raines (Mayor Cosmopolis, Chair Flood Authority).
 J. Vander Stoep (Private Attorney, Pe Ell Alternate Flood Authority).
 Jay Gordon (President Washington Dairy Federation and Chehalis Farmer).
 Rob Duff (Governor's Natural Resource Advisor).
 Keith Phillips (Governor's Energy and Environment Advisor).

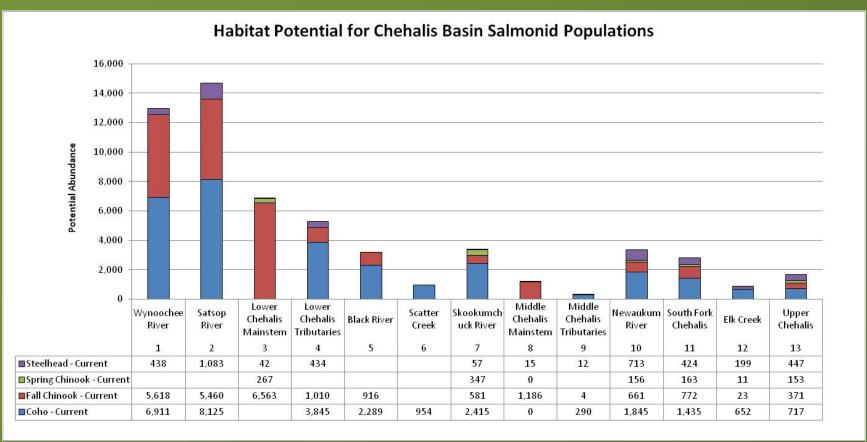
Restoring Aquatic Species



Salmon – Habitat Potential

Species	Current Spawner	Habitat Degradation
Spring Chinook Salmon	2,538	84%
Fall Chinook Salmon	24,317	47%
Coho Salmon	29,322	70%
Winter-run Steelhead	4,114	52%

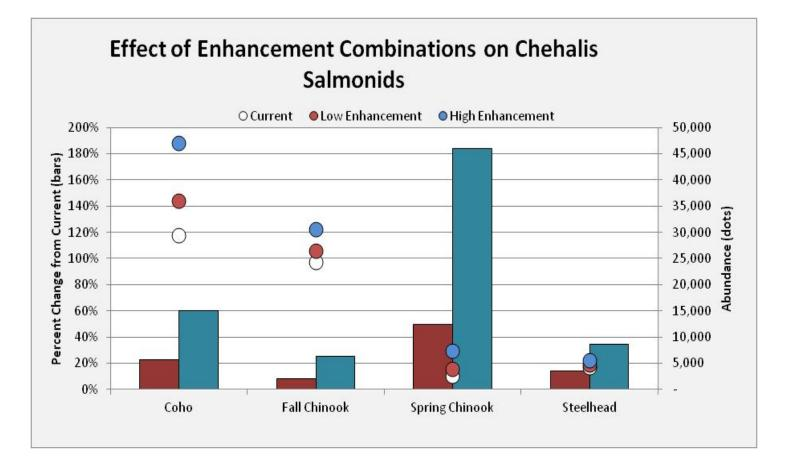
Existing Salmon Habitat Potential by Sub-Population



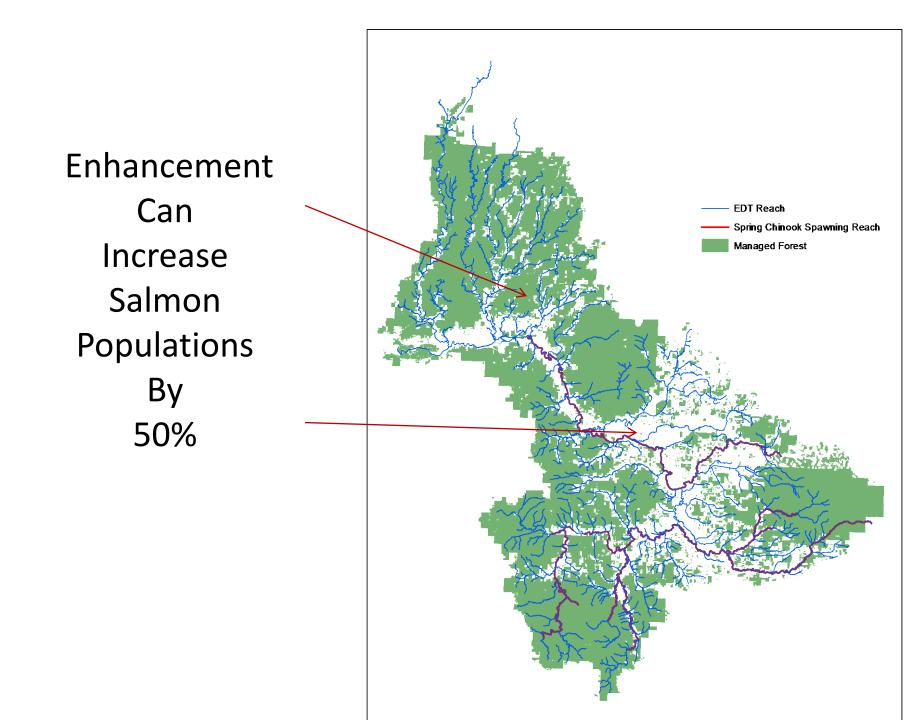
Habitat Restoration Actions

- 1. Remove barriers to fish passage (culverts) benefit to coho, steelhead and fall Chinook (not spring Chinook)
- 2. Benefits from Forest Practice regulations all stocks
- 3. Riparian enhancement to restore 50 and 70 percent of Spring Chinook spawning reaches outside of managed forests, 90 to 125 miles.
- 4. Two levels of effectiveness evaluated.

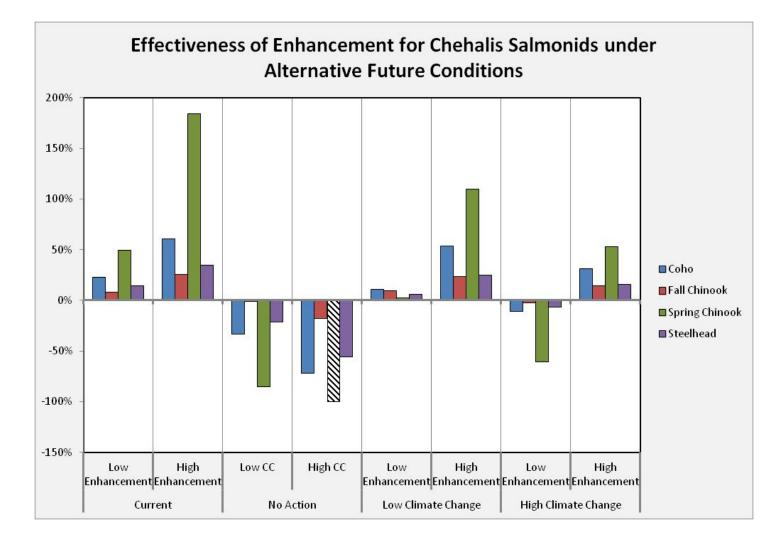
Results: Habitat Enhancement Combinations

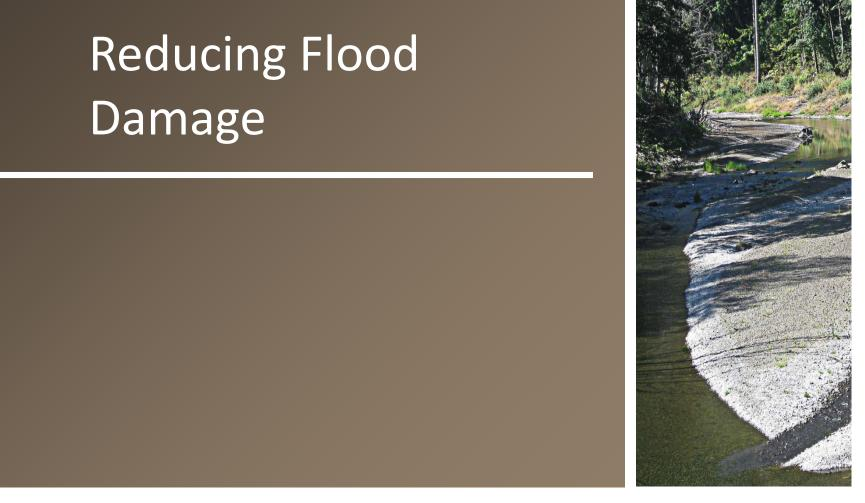


Bars: % change in abundance relative to current condition (left axis) Dots: Abundance of fish (right axis)



Enhancement + Climate Change (Basin Scale)





Past Analyses

- Levees
- Dredging
- Multiple Storage Options
- Relocation
- Floodplain reconnection
- By-pass channels

Reducing Flood Damage - Feasibility Analyses

- Water Retention Feasibility.
- Protection of I-5.
- Floodproofing and Small Projects
- Land Use Management.

Water Retention Structure Options Selected for Evaluation

Flood Retention RCC* Dam (FR-RCC)
Multipurpose RCC Dam (MP-RCC)
Multipurpose Rockfill Dam (MP-Rockfill)

*Roller Compacted Concrete (RCC)

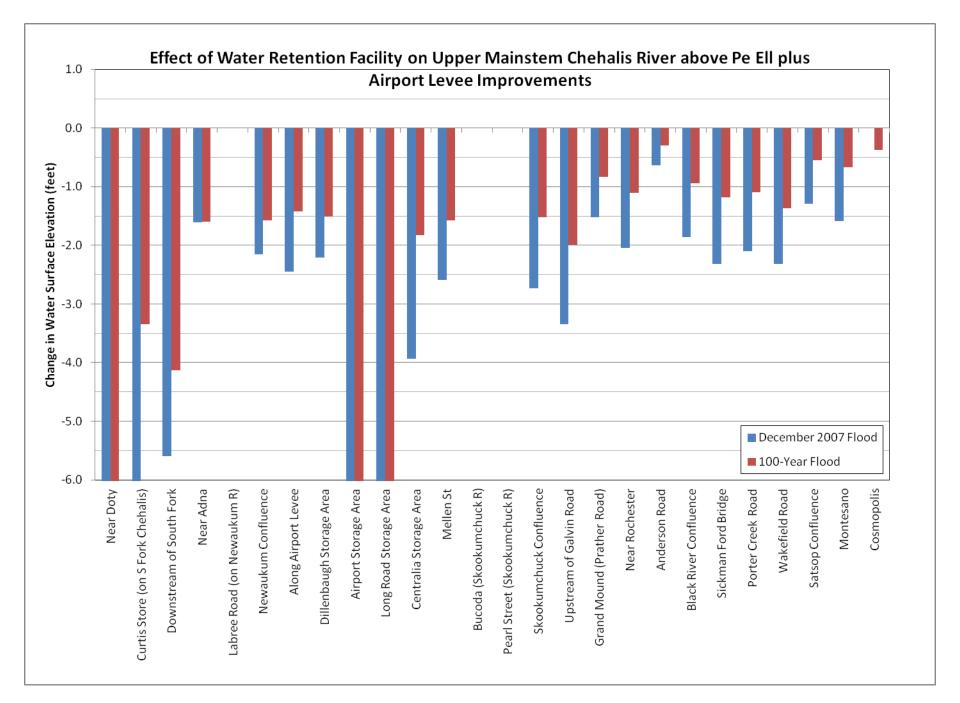
Flood Retention Only Reservoir



- Dam Height = 227'
- Spillway Crest Elev. = 628
- Dam Crest Elev. = 654
- Area = 860 Acres
- River Inundation Length = 6.8 mi
- Maximum Storage = 65K acre/feet

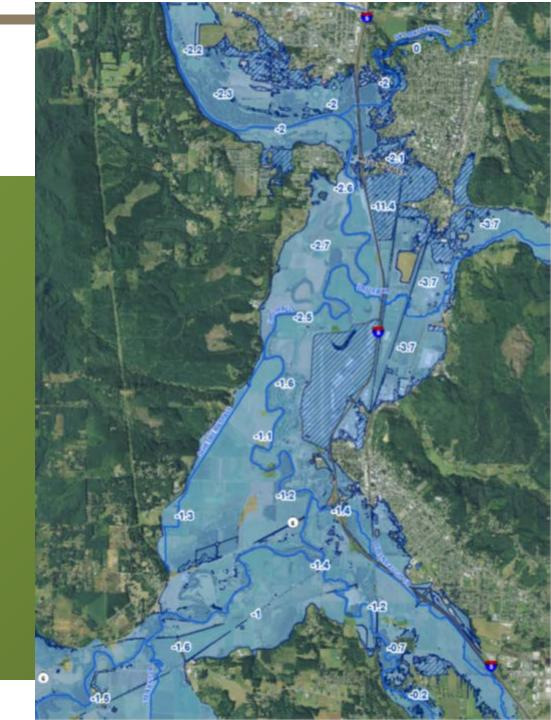
Objectives for Dam Operation

- Provide flood reduction in downstream areas
- Minimize fish and downstream environmental impacts
- Multi-purpose dam would store water during winter and release during summer for fisheries and water quality enhancement



Floodplain Map

 Flood reduction shown for 2007 event with dam



Summary of Flood Reduction Benefits

- Used 1 percent of time based on historic record
- Reduces flows by ~15% for 10-100 year
- 100 year to 40 year event, 1.5 feet lower in Centralia, 0.5 lower in Montesano.
- I-5 closed less frequently and for less time
- Multi-purpose increases summer low flows by factor of 3-6.

Changes in Fish Populations – Water Retention Structures

Species	% Change in Fish Population with FRO50
Spring Chinook	-8%
Fall Chinook	-2%
Coho	-2%
Steelhead	-4%
Total	-2.1%

Changes in Salmon Populations – Restoration and Water Retention

Low	High	Dam + Low	Dam + High
Restoration	Restoration	Restoration	Restoration
20.1%	54.8%	13.7%	41.9%

Other Species

• Response varied with species


 Much more data is needed to determine inchannel effects on Other Fish and Non-Fish species

Water Retention Damage Reduced/Cost

100 year estimates

- Damage reduced \$600M
- Flood Retention Only Dam Cost \$300M
- Multi-purpose Dam Cost \$400M

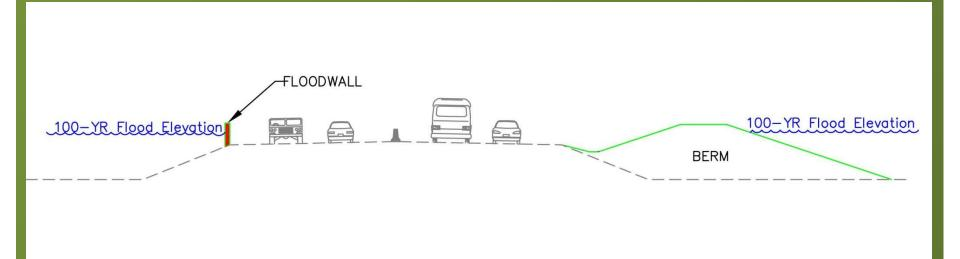
Protecting I-5



Protect I-5 with walls and levees Approach

- Design Concept for Walls
 - Install at edge of pavement
 - Use to avoid impacts


- Design Concept for Berms
 - Use where adjacent ground is not too high
 - Use to develop storm water treatment areas



I-5 Damage Reduced/Cost

- Damage reduced \$100M
- Cost \$109M
- I-5 not closed during 100 year flood event

Floodproofing



Structure Database

magery Date 775/2012

Delineate all structures in and near 500-year floodplain

© 2013 Google

46 48 31 34" N 123 07 48 68" W elev 116 ft


Google earth

Eye alt 4283 ft

Flood Proofing Costs (100 Year Event)

9,087 Structures Evaluated
Benefit \$150M
Cost \$90M


Land Use Management



Land Use Changes

- Prevent increase in damage
- Increase protection of natural functions
- Improve mapping
- Provide technical assistance to local governments

Combination of Actions



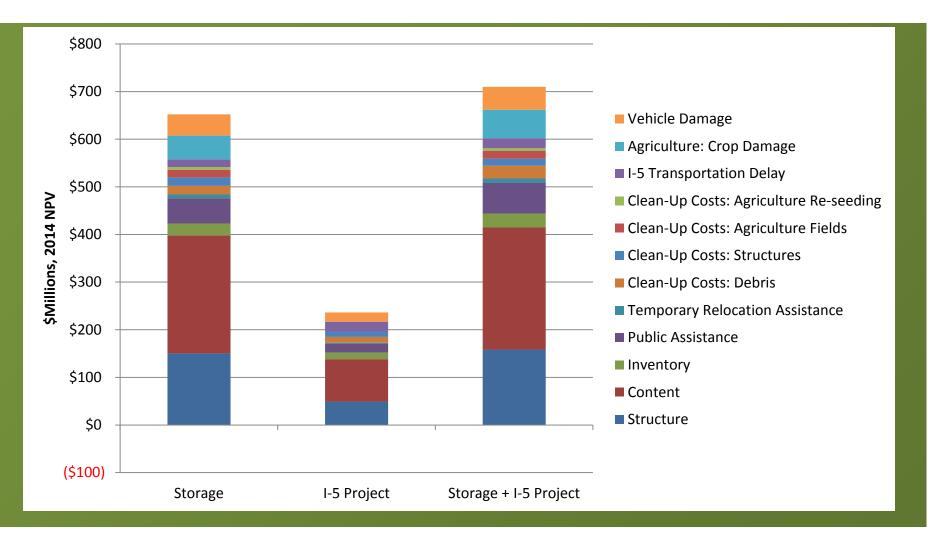
Alternatives Under Consideration

- Water retention, flood proofing, habitat restoration
- I-5, floodproofing, habitat restoration
- Water retention, I-5, floodproofing, habitat restoration

Small projects would be part of each alternative

Summary of Benefits

Expected Project Alternative 100-Year Net Present Value (\$2014)



Major Conclusions

- The basin is important for diversity of aquatic and semi aquatic species, most notably salmon and steelhead, mud minnow, and Oregon spotted frog.
- Climate change is factor the magnitude is uncertain
- The basin has gone decades without much attention, an immense amount of restoration is needed to recover, and it will have to be effective and extensive to overcome background degradation.
- Much work ahead to lay the ground work for restoration to be effective.

Major Conclusions

- Floodproofing is cost effective but insufficient by itself
- All dam options negatively impact fish and wildlife.
- Flood Retention only dam is cost effective but impacts need to be offset.
- I-5 walls are not cost effective.
- Combination of dam, floodproofing and restoration is cost effective.
- Flood damage is not eliminated.
- Sequencing of actions is critical to achieve the predicted results.

Next Steps

- Work Group Recommendations to Governor mid-November
- Governor Next Biennium Budget December
- Legislature Decision June 2015

More Information

- http://ruckelshauscenter.wsu.edu/ChehalisFloodin g.html
- https://www.ezview.wa.gov/chehalisfloodauthorit

Contact: Jim Kramer, Ruckelshaus Center 206.841.2145 or jkramer.consulting@gmail.com

Your Questions and Comments

I-5 Under Water BRUCE ELY / OREGONIAN

