Chehalis River Basin

Reducing Flood Damage and Enhancing Aquatic Species Across The Basin

February 11, 2014
City of Montesano
7:00 p.m.

Today's Presentation . . .

- Provide update
- Encourage discussion
- Key messages . . .
 - 1. Broad agreement -- For first time in a century there is broad agreement across the Basin on next steps to reduce flood damage and enhance salmon and aquatic species.



- **2.** Basin-wide strategy -- An action-oriented, multi-phased Basin-wide strategy is needed to protect communities along the river and enhance aquatic species.
- **3. Collaboration is key --** WA State Legislature, Governor's Office, Governor's Chehalis Basin Work Group, Chehalis River Basin Flood Authority, and WA State Agencies all working together = A <u>powerful force for action!</u>
- 4. Fundamental principle -- Solving one's problems doesn't increase another's.



Action . . .





3

"Governor's Chehalis Basin Work Group"

- Appointed by Gov. Gregoire (2012); Re-confirmed by Gov. Inslee (2013).
- Developed Next Steps Framework, \$28.2 capital budget request (2013-15).
- Looking Forward → Tasked by Gov. Inslee to <u>oversee implementation of 2013-15 budget</u>, <u>recommend next steps by mid-November 2014</u> for: Water retention; I-5; Other Basin improvements; Aquatic species enhancement.

Members are:

- David Burnett (Chairman Chehalis Tribe).
- Karen Valenzuela (Thurston County Commissioner, Vice-Chair Flood Authority).
- Vickie Raines (Mayor Cosmopolis, Chair Flood Authority).
- □ J. Vander Stoep (Private Attorney, Pe Ell Alternate Flood Authority).
- Jay Gordon (President Washington Dairy Federation and Chehalis Farmer).
- Sandi Triggs (Capital Budget Advisor to Governor).
- □ Keith Phillips (Governor's Energy and Environment Advisor).



"Chehalis River Basin Flood Authority"

Formed in 2008

- Formal body focused on: (1) flood hazard mitigation throughout the Basin; and (2) decision-making that is
 - □ informed by science.
 - protective of Basin residents/communities.
 - environmentally appropriate.



Basin jurisdictions represented

- Grays Harbor County
 - City of Aberdeen
 - City of Cosmopolis
 - City of Montesano
 - City of Oakville

- Lewis County
 - City of Centralia
 - City of Chehalis
 - City of Napavine
 - Town of Pe Ell

- Thurston County
 - Town of Bucoda



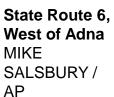
2007 Flood -- \$938M Basin-wide damage, \$300M lost economic activity (WA).



Exit 77 (I-5) in Chehalis STEVE RINGMAN / SEATTLE TIMES



City of Centralia STEVE RINGMAN / SEATTLE TIMES





← Photos Source: LEWIS COUNTY,
DIVISION OF EMERGENCY
MANAGEMENT



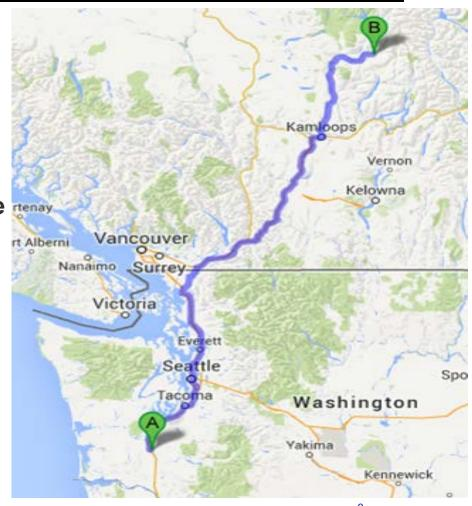
2007 Flood -- I-5 and Hwy 507 Interchange looking South.



City of Centralia and I-5 STEVE RINGMAN / SEATTLE TIMES

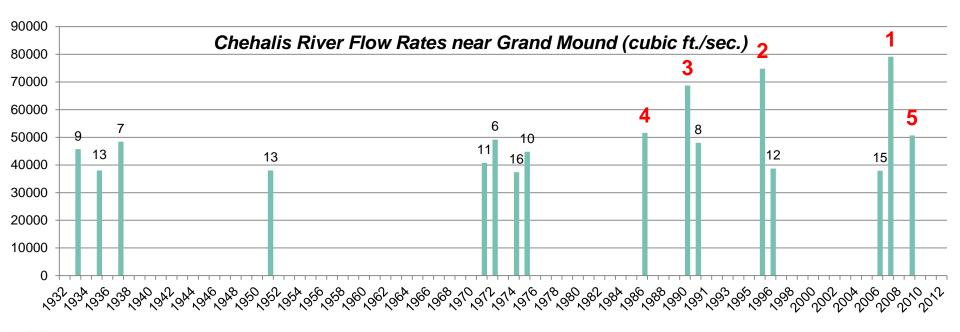


- 289,983 acre feet of measured water (12/03-08/2007).
- Equivalent to covering roadway between Chehalis and North of Kamloops with 1 foot of water 1-mile wide or covering . . .
 - 80% of Kitsap County.
 - 69% of Clark County.
 - 59% of Thurston County.





- Ranked high flow events (1932 2012) . . .
 - □ I-5 closed 1990, 1996, 2007, 2009
 - □ Five largest events since 1986 -- Frequent floods are getting worse and damage is increasing . . .





- Chehalis is the second largest river basin in the state, rich in natural resources . . .
- Salmon populations are 15-25% of historic levels.
- **TMDL** for the basin (http://www.ecy.wa.gov/programs/wq/tmdl/ChehalisRvrTMDLSummary.html).



Upper Chehalis (5/31/2010)

JAMES E. WILCOX / WILD GAME FISH

CONSERVATION INTERNATIONAL



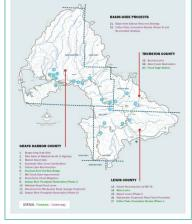


Solution = Basin-Wide Approach

Action-oriented, Multi-phase Approach

- 1. Basin-Wide Relationships
- 2. Hydraulic Understanding
- 3. Large Capitol Projects
- 4. Smaller-Scale Local Projects
- 5. Land Use, Floodplain Management
- 6. Enhance Salmon and Aquatic Species
- 7. Early Flood Warning
- 8. Outreach, Education and Communication







1. Basin-Wide Relationships



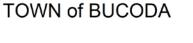


























City of Montesano Home of the Tree Farm www.montesano.us













2. Hydraulic Understanding

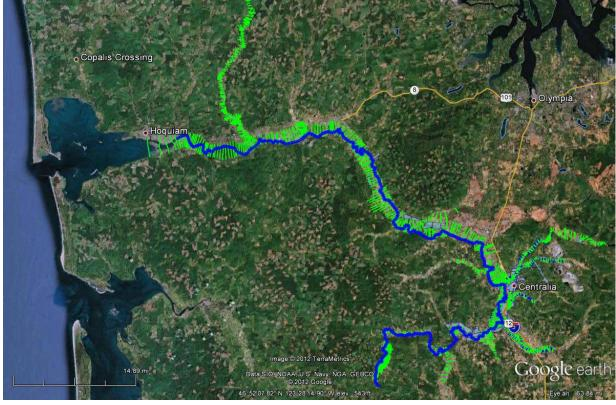
- **Science-based model --** To inform decision-makers on hydraulic effects of potential flood relief options (at basin-wide and localized scales).
- 108 miles -- Mouth of Chehalis River upstream to Pe Ell (108 miles).

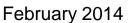
Draft Report - Chehalis River Hydraulic Model Development Project



Prepared for:

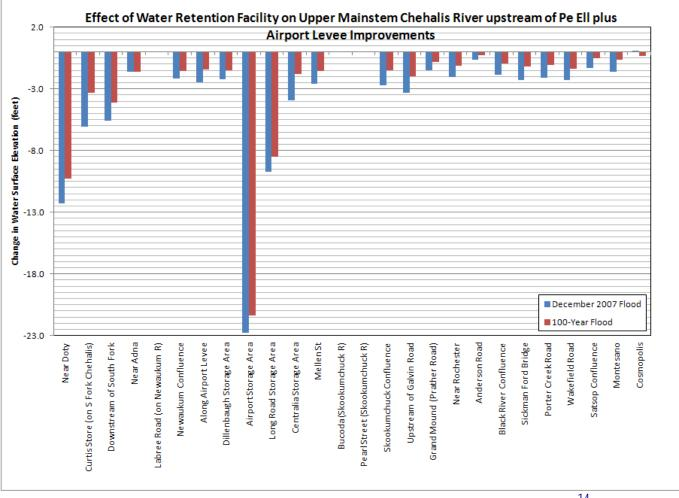
July 23, 2012





2. Hydraulic Understanding


Example: Basinwide effects analysis (Watershed Science and Engineering; Chehalis **Basin Flood Hazard** Mitigation Alternatives Report analysis; 12/2012)





3. Large Capitol Projects

- Technical team evaluating safety, feasibility of upper basin water retention structure -- field visits, site and design considerations, world-wide research, etc.
 - Permanent reservoir with fish passage or Run-of-the-river without permanent reservoir.
 - Roller compact concrete or Earthen fill.
 - Flood-control only or Multi-purpose.
- **WSDOT evaluating alternatives to protect Interstate 5** levees, walls, raise, etc.
- Comprehensive set of recommendations to Governor, Legislature (11/2014).



Photos Source: ANCHOR QEA www.ezview.wa.gov

Governor's Work Group -- November 13, 2014 (Policy Workshop #1)

Meeting Documents:

- · Agenda and Meeting Location for upcoming Policy Workshop #1 -- Click here.
- Presentation 1: Work Group Charge and Process for Developing Recommendations -- Click here
- Presentation 2: Design Storm Selection -- Click here.
- Presentation 3: Chehalis River Aquatic Species -- Click here.
- Presentation 4: Aquatic Species Enhancement Plan -- Click here.
- Presentation 5: Alternatives for Reducing Flood Damage -- Click here
- Presentation 6: Dam Design and Fish Passage Research Findings -- Click here.
- Presentation 7: Methods for Comparing Alternatives -- Click here.



15

2012 Capital Budget:

\$5.0M – Local projects.

2013 Capital Budget:

\$15.2M -- Local projects, aquatic species enhancement. Local Projects Funded (2013):



Local Projects Funded (2012):



Critter Pads Funded (2012):



Gages Funded (2011):





View <u>Projects Funded</u> in a larger map

(https://www.ezview.wa.gov/site/alias__1492/34489/local_projects.aspx)



		2012 (\$)	2013 (\$)
GRAYS HARBOR COUNTY			
1 - Aberdeen	Burger King Trail/Dike	24,600	140,000
2 - Aberdeen	Dike Bank of Wishkah North of Highway	47,000	270,000
3 - Aberdeen	Market Street Dike	0	670,000
4 - Aberdeen	Southside Dike/Levee Certification	50,000	0
5 - Chehalis Tribe	Oxbow Lake Reconnection	0	1,149,009
6 - Chehalis Tribe	Sickman-Ford Overflow Bridge	2,075,000	0
7 - Cosmopolis	Mill Creek Dam Improvement	0	737,750
8 - Grays Harbor County	Elma-Porter Flood Mitigation	0	584,000
9 - Grays Harbor County	Satsop River Floodplain Restoration (Phase I)	50,000	0
10 - Grays Harbor Count	y Wishkah Road Flood Levee	125,000	690,000
11 - Montesano	Revetment for Montesano Rd., Sewage Treatment Plant, Mary's River Lumber	102,426	6,000,000
12 - WDFW	Satsop River Floodplain Restoration (Phase II)	450,000	0
LEWIS COUNTY			
13 - Chehalis Tribe	Oxbow Reconnection at RM 78	0	602,383
14 - Lewis County	Adna Levee	244,145	0
15 - Lewis County	Airport Levee (Phase I)	1,239,829	0
16 - Pe Ell	Wastewater Treatment Plant Flood Prevention Dike	0	521,000
17 - WSCC	Critter Pads, Evacuation Routes (Phase I)	500,000	0
THURSTON COUNTY			
18 - Bucoda	Bucoda Levee	42,000	305,000
19 - Chehalis Tribe	Allen Creek Restoration	0	987,645
20 - Chehalis Tribe	Flood Gage Station	50,000	0
BASIN-WIDE			
21 - TBD	Basin-wide Salmon Recovery Strategy	0	1,350,000
22 - WSCC	Critter Pads, Evacuation Routes (Phase II) and Geomorphic Analysis	0	850,000
		\$ 5,000,000	\$ 14.856.787

CHEHALIS
RIVER BASIN
FLOOD AUTHORITY

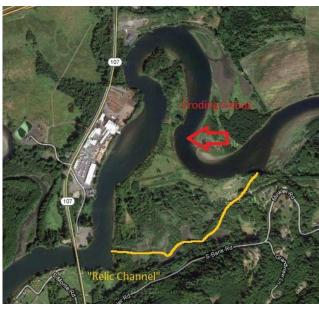
\$ 5,000,000 \$ 14,856,787

Revetment to Protect Montesano Road, Adjacent Facilities

- Mary's River Lumber = 120 family wage jobs.
- State Highway (SR 107) = At risk of damage.
- Montesano STP = Risk of overtopping.
- □ Solutions and Alternative = Balance time, cost, results.
- □ Project <u>website</u>.





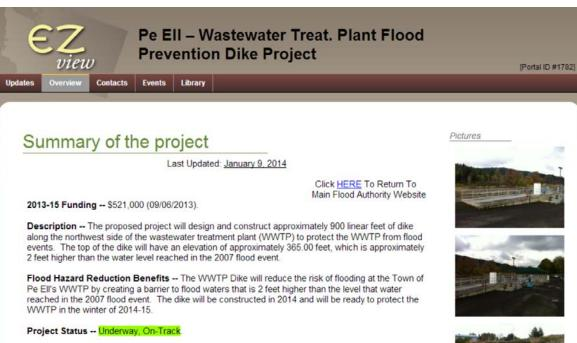




February 2014

Pe EII -- WWTP Flood Prevention Dike

- Construct 900 foot dike between river and WWTP.
- □ Final elevation to be 2 feet higher than 2007 flood.
- □ Project <u>website</u>.









5. Land Use, Floodplain Management

- Analyze local floodplain management programs across the Basin and, where appropriate, make recommendations to:
 - protect existing homes/businesses.
 - ensure new development does not increase flood hazard risk.
 - identify ways to reduce flood insurance rates.
 - address properties that are repetitively flood damaged.

LEWIS COUNTY NOTICE TO CONSULTANTS FOR:

Request for Proposals (RFP) Floodplain Management Analysis

Lewis County is seeking a qualified consulting firm or team to provide professional services to complete a floodplain management analysis report for jurisdictions in the Chehalis Basin.

PROJECT DESCRIPTION

Lewis County, Fiscal Agent for the Chehalis River Basin flood Authority, is seeking a qualified consulting firm or team to provide professional services to complete a floodplain management analysis report for jurisdictions in the Chehalis Basin; provide technical assistance to explore potential local and regional cooperative efforts that allow jurisdictions to improve local floodplain management, and work with the local governments in the Basin to develop a strategic approach for buyouts, elevating structures, and other techniques to address repetitive loss properties. The work in this proposal is part of the 2013-2015 Chehalis Basin Strategy, a State of Washington effort to reduce flood damage and enhance aquatic species in the Chehalis River Basin. For more information, view the Ruckelshaus Center's Chehalis Basin project site: http://ruckelshauscenter.wsu.edu/ChehalisFlooding.html

Interested consultants shall provide a letter of interest, approach/methodology, budget, personnel resume(s), experience related to this project, and client references.

Contract work to be completed by August 31, 2014.



6. Enhance Salmon (Aquatic Species)

- Collect aquatic species, water quality, hydrologic data.
- Model analyses to understand impacts/benefits on fish, wildlife, water quality, sediment, streamflow and flooding.
- Develop DRAFT and FINAL aquatic species enhancement plan.
- Comprehensive set of recommendations to Governor, Legislature (11/2014).



Seine collections (Chehalis River)



Downstream snorkel surveys (Chehalis River)




7. Early Flood Warning

- www.chehalisriverflood.com
- Front-facing website.
- Data collection, data synchronization.

Improved forecasting, early-warning.



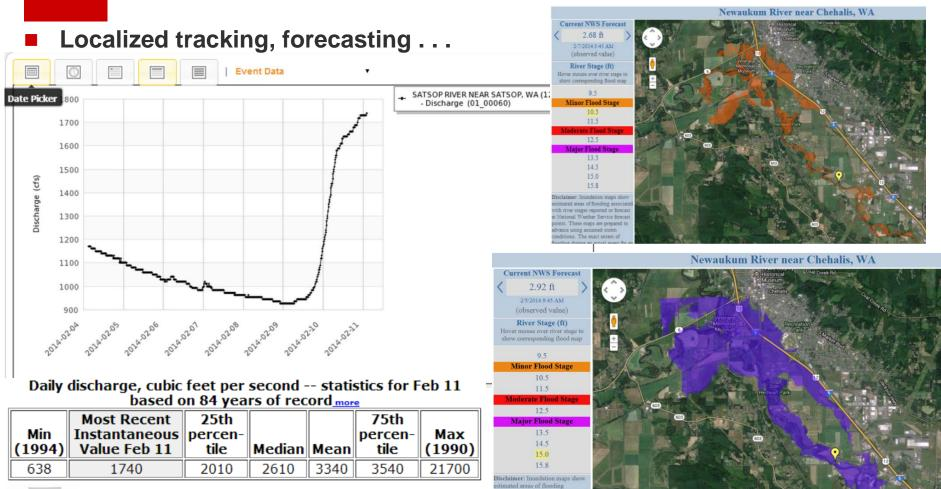






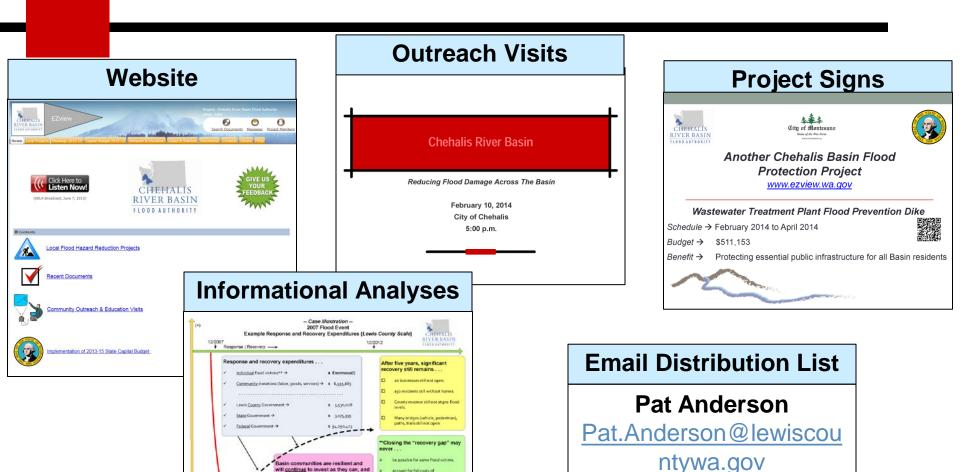


7. Early Flood Warning





8. Outreach, Education and Communication





will continue to invest as they can, and

Resources, Additional Information . . .



http://ruckelshauscenter.wsu.e du/ChehalisFlooding.html

William D. Ruckelshaus Center

INIVERSITY OF WASHINGTON

UNIVERSITY

W EVANS SCHOOL
OF PUBLIC AFFAIRS

I Want to Give

Contact Us

About Us

Services

Projects

Publications

News/Media

Project Criteria

Chehalis Flooding

Upcoming Policy Workshop

The Chehalis Basin Strategy "Reducing Flood Damage and Enhancing Aquatic Species" Policy Workshop will be held on November 13, 2013 from 8:30am - 4:30pm at the Great Wolf Lodge in Centralia, WA. This workshop is open to the public. For more information, read the agenda.

Project Description

The Chehalis Basin has repeatedly flooded over the past decades. There have been seven major floods in the past 30 years alone. The 2007 flood caused over \$900 million in private and public damages, as well as closed Interstate 5 and a major rail line for days. The 2010-11 Washington State Legislature passed Engrossed Substitute House Bill (ESHB) 2020, which required the Office of Financial Management (OEM) to produce a report for the Governor and Legislature that identifies recommended priority flood hazard mitigation projects in the Chehalis River Basin. The Center was asked by the Governor's Office. to help OFM-in collaboration with the five state agencies, affected and interested federal agencies, 2 tribal governments, and 12 local governments-produce the report. The Center's tasks were to coordinate the report using technical information provided by other agencies and organizations, and to conduct a situation assessment of flood alternatives and relationships between the responsible parties and stakeholders. The report was completed in December 2012.

In August 2012, the Governor's Office asked the Center to facilitate a small work group convened by the Governor to inform the Governor's recommendations for the 2013-15 biennial budget. A framework document containing the group's consensus recommendations was presented to the Governor in November 2012. Then-Governor Gregoire endorsed the group's recommendations (as has current Governor Jay Inslee). In June 2013, the Legislature passed the 2013-15 biennium capital budget with \$28.2 million to fund the work group's recommendations. A summary of the budget for that work is located on right hand side of this page.

Governor Inslee requested the work group to continue to provide advice over the next two years to OFM on the implementation of these

Documents and Resources

Read the January 2014 Chehalis Basin Strategy (2 MB PDF)

View the November 13 policy workshop slide deck (12 MB

Read the <u>Chehalis Basin</u> <u>Strategy Overview for 2013-2015</u> (437 KB PDF)

Read the <u>Chehalis River Basin</u> Flood Damage Reduction 2013-2015 Capital Budget, approved by the Legislature in June 2013

Read the work group's <u>brief on</u> the capital budget proposal (279

Read the work group's framework (70.7 KB PDF) or summary of their recommendations (42.5 KB

Read the <u>Alternatives Report</u> (11.5 MB PDF)

Read the Executive Summary of the Alternatives Report (2 MB PDF)

Read the <u>Comments on the Draft</u> <u>Report</u> as of 9-25-12 (1.6 MB PDF)

WSDOT Report: I-5 Protection Flood Report (7 MB PDF)





ecent Documents

Community Outreach & Education Visits

mentation of 2013-15 State Capital Budget



Chehalis River near Doty USGS





Clearing Mud in Curtis, WA STEVE RINGMAN / SEATTLE TIMES





Curtis, WA, Aftermath of 7 Feet of Water STEVE RINGMAN / SEATTLE TIMES





Chandler Road Bridge near Doty, WA STEVE RINGMAN / SEATTLE TIMES







30





February 2014

I-5 Under Water BRUCE ELY / OREGONIAN





Chehalis, WA STEVE RINGMAN / SEATTLE TIMES







February 2014

Jackson Street, Centralia, WA STEVE RINGMAN / SEATTLE TIMES





I-5 Under Water BRUCE ELY / OREGONIAN





Photos Source: WSDOT



February 2014





February 2014











Wakefield Road, Elma, WA GREG GILBERT / SEATTLE TIMES



For Further Information . . .

Vickie Raines, Chair

Chehalis River Basin Flood Authority (*Member*, Governor's Chehalis Basin Work Group) 360/590-4100

vraines@cosmopolis.us.com

Edna Fund, Chair

Community Outreach and Education Committee (Flood Authority)

360/269-7515

Edna.Fund@lewiscountywa.gov

Ken Estes, Montesano Rep.

Chehalis River Basin Flood Authority 360/249-3021 x-102

mayor@montesano.us

Jim Kramer, Facilitator

Governor's Chehalis Basin Work Group, and Chehalis River Basin Flood Authority 206/841-2145

jkramer.consulting@gmail.com

Scott Boettcher, Staff

Chehalis River Basin Flood Authority 360/480-6600

scottb@sbgh-partners.com



Thank You . . .

Thank You!

Note:

This Presentation Is Posted To

"Chehalis River Basin Flood Authority" Website

at www.ezview.wa.gov.

