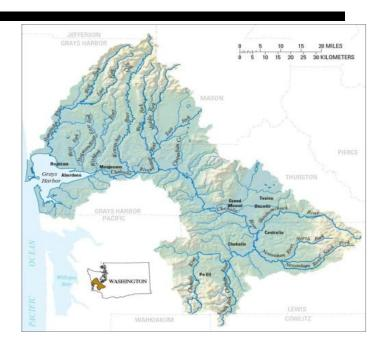
#### **Chehalis River Basin**

Reducing Flood Damage and Enhancing Aquatic Species Across The Basin

November 20, 2014
Thurston County SSWAB Meeting
5:50 p.m.

## Today's Presentation . . .

- Provide update
- Encourage discussion
- Key messages . . .
  - 1. **Broad agreement** -- For first time in a century there is progress across the Basin on <a href="next steps">next steps</a> to reduce flood damage and enhance salmon and aquatic species.



- **2. Basin-wide strategy --** An <u>action-oriented, multi-phased</u> Basin-wide strategy is needed to protect communities along the river and to enhance aquatic species.
- **3. Collaboration is key --** WA State Legislature, Governor's Office, Governor's Chehalis Basin Work Group, Chehalis River Basin Flood Authority, and WA State Agencies all working together = <a href="Action">Action</a>!
- 4. Fundamental principle -- Solving one's problems doesn't increase another's.



### Action . . .





## "Chehalis River Basin Flood Authority"

#### Formed in 2008

- Formal body focused on: (1) flood hazard mitigation throughout the Basin; and (2) decision-making that is . . .
  - informed by science.
  - protective of Basin residents/communities.
  - environmentally appropriate.



#### Basin jurisdictions represented

- Grays Harbor County
  - City of Aberdeen
  - City of Cosmopolis
  - City of Montesano
  - City of Oakville

- Lewis County
  - City of Centralia
  - City of Chehalis
  - City of Napavine
  - Town of Pe Ell





Town of Bucoda



### "Governor's Chehalis Basin Work Group"

- Appointed by Gov. Gregoire (2012); Re-confirmed by Gov. Inslee (2013).
- Developed Next Steps Framework, \$28.2 capital budget request (2013-15).
- Looking Forward → Tasked by Gov. Inslee to <u>oversee implementation of 2013-15</u> <u>budget</u>, <u>recommend next steps by mid-November 2014</u> for: Water retention; I-5; Other Basin improvements; Aquatic species enhancement.

#### Members are:

- Vickie Raines (Mayor Cosmopolis, Chair Flood Authority).
- □ Karen Valenzuela (Thurston County Commissioner, Vice-Chair Flood Authority).
- David Burnett (Chairman Chehalis Tribe).
- J. Vander Stoep (Private Attorney, Pe Ell Alternate Flood Authority).
- Jay Gordon (President Washington Dairy Federation and Chehalis Farmer).
- □ Rob Duff (Governor's Natural Resources and Environment Advisor).
- Keith Phillips (Governor's Climate and Energy Advisor).



Ę

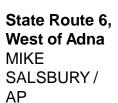
2007 Storm -- \$938M Basin-wide damage, \$300M lost economic activity (WA).



Exit 77 (I-5) in Chehalis STEVE RINGMAN / SEATTLE TIMES



City of Centralia
STEVE RINGMAN / SEATTLE TIMES





Photos Source: LEWIS COUNTY,
DIVISION OF EMERGENCY
MANAGEMENT



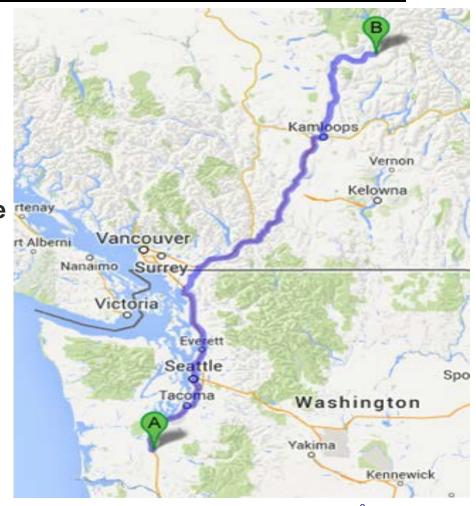
■ 2007 Flood -- I-5 and Hwy 507 Interchange looking South.





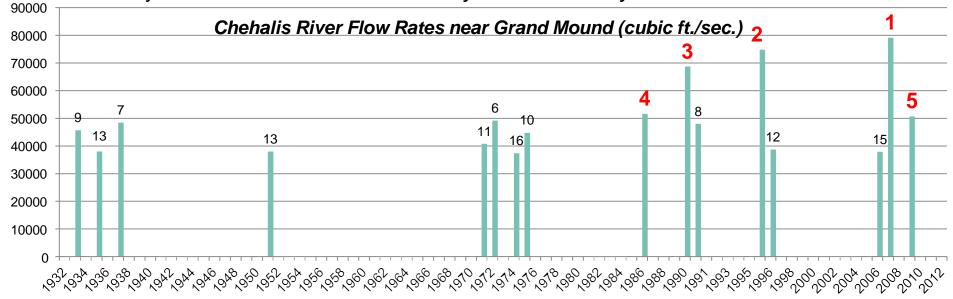


- 289,983 acre feet of measured water (12/03-08/2007).
- Equivalent to covering roadway between Chehalis and North of Kamloops with 1 foot of water 1-mile wide or covering . . .
  - 80% of Kitsap County.
  - 69% of Clark County.
  - 59% of Thurston County.





- Ranked high flow events (1932 2012) . . .
  - I-5 closed 1990, 1996, 2007, 2009.
  - □ Five largest events since 1986 -- Frequent floods are getting worse and damage is increasing . . .
  - □ 100 year flood estimate -- *Increased by 33% in last 30 years.*





- Chehalis is the second largest river basin in the state, rich in natural resources . . .
- Salmon populations are 15-25% of historic levels.
- TMDL for the basin (http://www.ecy.wa.gov/programs/wq/tmdl/ChehalisRvrTMDLSummary.html).



Upper Chehalis (5/31/2010)

JAMES E. WILCOX / WILD GAME FISH

CONSERVATION INTERNATIONAL





#### Salmon-habitat potential

Species	Current (#fish)	Natural Conditions (#fish)	Habitat Impairment
Spring Chinook Salmon	3,349	15,287	78%
Fall Chinook Salmon	25,459	46,052	45%
Coho Salmon	24,144	78,986	69%
Winter-run Steelhead	4,557	8,102	44%

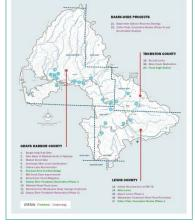


## Solution = Basin-Wide Approach

#### Action-oriented. Multi-phase Approach

- 1. Basin-Wide Relationships
- 2. Hydraulic Understanding
- 3. Large Capitol Projects
- 4. Smaller-Scale Local Projects
- 5. Land Use, Floodplain Management
- 6. Enhance Salmon and Aquatic Species
- 7. Early Flood Warning
- 8. Outreach, Education and Communication







## 1. Basin-Wide Relationships





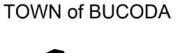










































## 2. Hydraulic Understanding

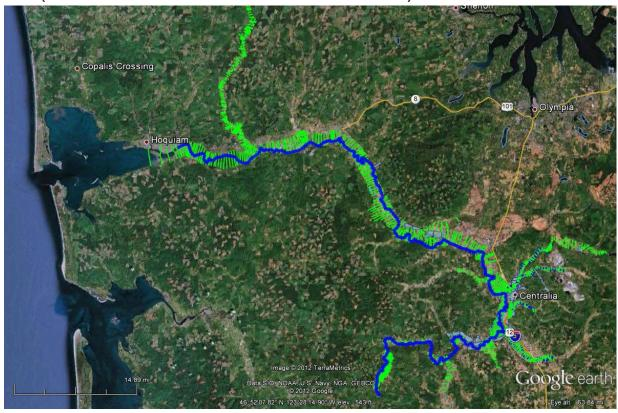
- Science-based model -- To inform decision-makers on hydraulic effects of potential flood relief options (at basin-wide and localized scales).
- **108 miles --** Mouth of Chehalis River upstream to Pe Ell (108 miles).

Draft Report - Chehalis River Hydraulic Model Development Project



Prepared for:

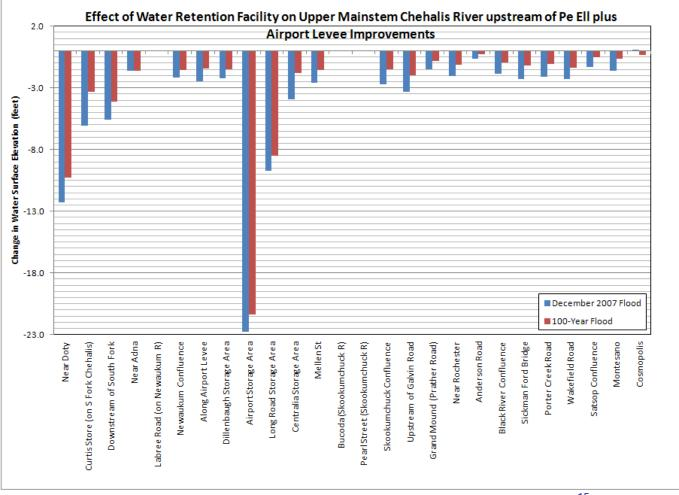
July 23, 2012





## 2. Hydraulic Understanding

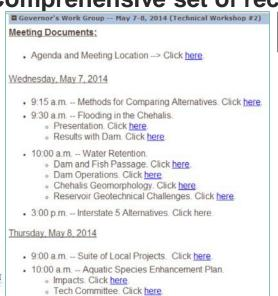
■ Example: Basinwide effects analysis (Watershed Science and Engineering; Chehalis Basin Flood Hazard Mitigation Alternatives Report analysis; 12/2012)






## 3. Large Capitol Projects

- Technical team evaluating safety, feasibility of upper basin water retention structure -- field visits, site and design considerations, world-wide research, etc.
  - Permanent reservoir with fish passage or Run-of-the-river without permanent reservoir.
  - Roller compact concrete or Earthen fill.
  - Flood-control only or Multi-purpose.
- WSDOT evaluating alternatives to protect Interstate 5 levees, walls, raise, etc.
- Comprehensive set of recommendations to Governor, Legislature (11/2014).



www.ezview.wa.gov/chehalisfloodauthority



Photos

← Source:

ANCHOR QEA

16

Nov. 2014







**Burger King Trail/Dike** 

## 4. Smaller-Scale Local Projects

#### 2012 Supplem. Capital Budget:

\$5.0M – Local projects.

#### 2013-15 Capital Budget:

\$15.2M -- Local projects, aquatic species enhancement.

#### 2015-17 Capital Budget:

\$??M – More local projects.

Local Projects Funded (2012, 2013-

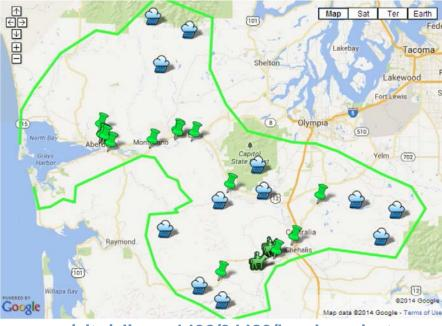


Critter Pads Funded (2012):



Gages Funded (2011):





https://www.ezview.wa.gov/site/alias 1492/34489/local projects.aspx



Another Chehalis Basin Flood Protection Project ebruary 2014 to April 2014 Protecting essential public infrastructure for all Basin residents 17

Nov. 2014

## 4. Smaller-Scale Local Projects





- Revetment to Protect Montesano Road, Adjacent Facilities
  - Mary's River Lumber = 120 family wage jobs.
  - □ State Highway (SR 107) = At risk of damage.
  - Montesano STP = Risk of overtopping.
  - □ Solutions and Alternative = Balance time, cost, results.
  - Project <u>website</u>.











## 5. Land Use, Floodplain Management

- Analyze local floodplain management programs across the Basin and, where appropriate, make recommendations to:
  - protect existing homes/businesses.
  - ensure new development does not increase flood hazard risk.
  - identify ways to reduce flood insurance rates.
  - address properties that are repetitively flood damaged.

#### LEWIS COUNTY NOTICE TO CONSULTANTS FOR:

#### Request for Proposals (RFP) Floodplain Management Analysis

Lewis County is seeking a qualified consulting firm or team to provide professional services to complete a floodplain management analysis report for jurisdictions in the Chehalis Basin.

#### PROJECT DESCRIPTION

Lewis County, Fiscal Agent for the Chehalis River Basin flood Authority, is seeking a qualified consulting firm or team to provide professional services to complete a floodplain management analysis report for jurisdictions in the Chehalis Basin; provide technical assistance to explore potential local and regional cooperative efforts that allow jurisdictions to improve local floodplain management, and work with the local governments in the Basin to develop a strategic approach for buyouts, elevating structures, and other techniques to address repetitive loss properties. The work in this proposal is part of the 2013-2015 Chehalis Basin Strategy, a State of Washington effort to reduce flood damage and enhance aquatic species in the Chehalis River Basin. For more information, view the Ruckelshaus Center's Chehalis Basin project site: <a href="http://ruckelshauscenter.wsu.edu/ChehalisFlooding.html">http://ruckelshauscenter.wsu.edu/ChehalisFlooding.html</a>

Interested consultants shall provide a letter of interest, approach/methodology, budget, personnel resume(s), experience related to this project, and client references.

Contract work to be completed by August 31, 2014.



## 6. Enhance Salmon (Aquatic Species)

- Collect aquatic species, water quality, hydrologic data.
- Model analyses to understand impacts/benefits on fish, wildlife, water quality, sediment, streamflow and flooding.
- Develop DRAFT and FINAL aquatic species enhancement plan.
- Comprehensive set of recommendations to Governor, Legislature (11/2014).



Seine collections (Chehalis River)



Downstream snorkel surveys (Chehalis River)



## 6. Enhance Salmon (Aquatic Species)

# Other Fish and Aquatic Species

















Nov. 2014



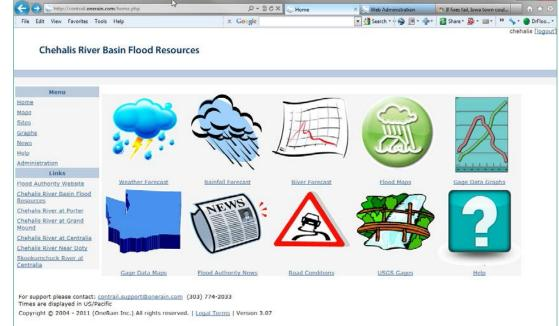
## 7. Early Flood Warning

- www.chehalisriverflood.com
- **■** Front-facing website.
- Data collection, data synchronization.
- Improved forecasting, early-warning.



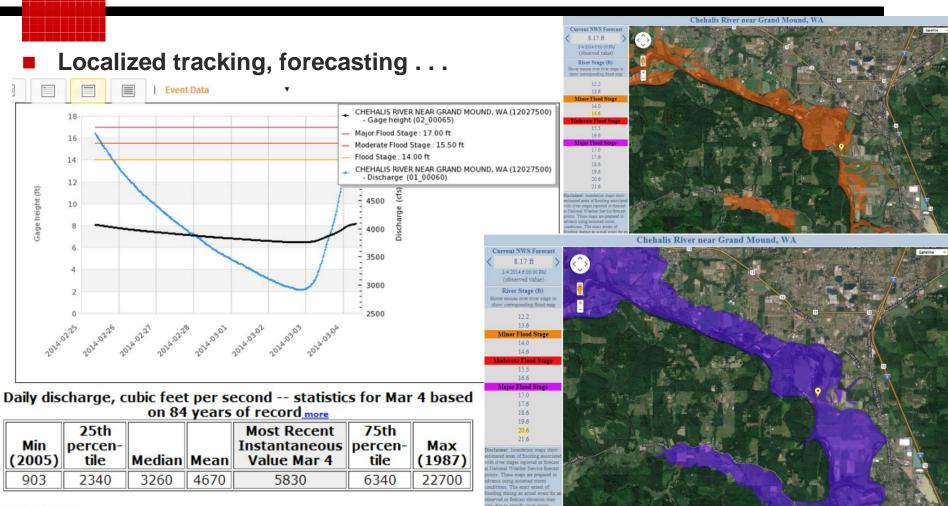










## 7. Early Flood Warning



CHEHALIS RIVER BASIN

### 8. Outreach, Education and Communication





#### **Email Distribution List**

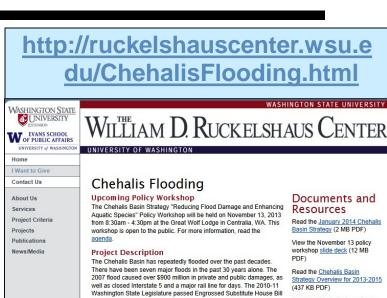
#### **Pat Anderson**

Pat.Anderson@lewiscou ntywa.gov



### Resources, Additional Information . . .





(ESHB) 2020, which required the Office of Financial Management. (OFM) to produce a report for the Governor and Legislature that identifies recommended priority flood hazard mitigation projects in the Chehalis River Basin. The Center was asked by the Governor's Office to help OFM-in collaboration with the five state agencies, affected and interested federal agencies, 2 tribal governments, and 12 local governments-produce the report. The Center's tasks were to coordinate the report using technical information provided by other agencies and organizations, and to conduct a situation assessment of flood alternatives and relationships between the responsible parties and stakeholders. The report was completed in December 2012.

In August 2012, the Governor's Office asked the Center to facilitate a small work group convened by the Governor to inform the Governor's recommendations for the 2013-15 biennial budget. A framework document containing the group's consensus recommendations was presented to the Governor in November 2012. Then-Governor Gregoire endorsed the group's recommendations (as has current Governor Jay Inslee). In June 2013, the Legislature passed the 2013-15 biennium capital budget with \$28.2 million to fund the work group's recommendations. A summary of the budget for that work is located on right hand side of this page.

Governor Inslee requested the work group to continue to provide advice over the next two years to OFM on the implementation of these

#### Documents and Resources

Read the January 2014 Chehalis Basin Strategy (2 MB PDF)

View the November 13 policy workshop slide deck (12 MB

Read the Chehalis Basin Strategy Overview for 2013-2015

Read the Chehalis River Basin Flood Damage Reduction 2013-2015 Capital Budget, approved by the Legislature in June 2013

Read the work group's brief on the capital budget proposal (279

Read the work group's framework (70.7 KB PDF) or summary of their recommendations (42.5 KB

Read the Alternatives Report (11.5 MB PDF)

Read the Executive Summary of the Alternatives Report (2 MB

Read the Comments on the Draft Report as of 9-25-12 (1.6 MB

WSDOT Report: 1-5 Protection Flood Report (7 MB PDF)



Nov. 2014



Chehalis River near Doty USGS





Clearing Mud in Curtis, WA STEVE RINGMAN / SEATTLE TIMES





Curtis, WA, Aftermath of 7 Feet of Water STEVE RINGMAN / SEATTLE TIMES





Chandler Road Bridge near Doty, WA STEVE RINGMAN / SEATTLE TIMES











Nov. 2014

I-5 Under Water BRUCE ELY / **OREGONIAN** 





Chehalis, WA STEVE RINGMAN / SEATTLE TIMES







Jackson Street, Centralia, WA STEVE RINGMAN / SEATTLE TIMES





I-5 Under Water BRUCE ELY / OREGONIAN





Photos Source: WSDOT



Nov. 2014













Wakefield Road, Elma, WA GREG GILBERT / SEATTLE TIMES





#### For Further Information . . .

#### Vickie Raines, Chair

Chehalis River Basin Flood Authority (*Member*, Governor's Chehalis Basin Work Group) 360/590-4100

vraines@cosmopolis.us.com

#### Edna Fund, Chair

Community Outreach and Education Committee (Flood Authority)

360/269-7515

Edna.Fund@lewiscountywa.gov

#### Karen Valenzuela, Vice-Chair

Chehalis River Basin Flood Authority (*Member*, Governor's Chehalis Basin Work Group 360/786-5440

ValenzK@co.thurston.wa.us

#### Jim Kramer, Facilitator

Governor's Chehalis Basin Work Group, and Chehalis River Basin Flood Authority 206/841-2145

jkramer.consulting@gmail.com

#### Scott Boettcher, Staff

Chehalis River Basin Flood Authority 360/480-6600

scottb@sbgh-partners.com



#### Thank You . . .

# Thank You!

#### Note:

This Presentation Is Posted To "Chehalis River Basin Flood Authority" Website

at <u>www.ezview.wa.gov/chehalisfloodauthority</u>.

