Chehalis River Basin Flood Authority

Reducing Flood Damage <u>and</u> Restoring Aquatic Species

1:00 p.m. (Bucoda) 3:00 p.m. (Cosmopolis) February 13, 2020

Today's Presentation . . .

- Provide update, encourage discussion.
- Key messages . . .
 - **1.** *Broad agreement --* For first time in a century there is progress across the Basin on <u>next steps to</u> reduce flood damage and enhance aquatic species.



- **2.** *Basin-wide strategy --* An <u>action-oriented</u>, <u>multi-phased</u> Basin-wide strategy is key to protecting communities along the river and to enhancing aquatic species.</u>
- **3.** *Collaboration is key --* WA Legislature, Governor's Office, Chehalis Basin Tribes, Office of Chehalis Basin, Chehalis Basin Board, Chehalis River Basin Flood Authority, and many Federal, State and Local Agencies all working together = <u>Action</u>!
- 4. Fundamental principle -- Solving one's problems doesn't increase another's.



Action . . .




Photo Source: THE CHRONICLE →



"Chehalis River Basin Flood Authority"

- Formed in 2008
- Formal body focused on: (1) flood hazard mitigation throughout the Basin; and (2) decision-making that is . . .
 - □ informed by science.
 - protective of Basin residents/communities.
 - environmentally appropriate.

Basin jurisdictions represented

- Grays Harbor County
 - City of Aberdeen
 - City of Cosmopolis
 - City of Hoquiam
 - City of Montesano
 - City of Oakville

- Lewis County
 - City of Centralia
 - City of Chehalis
 - City of Napavine
 - Town of Pe Ell

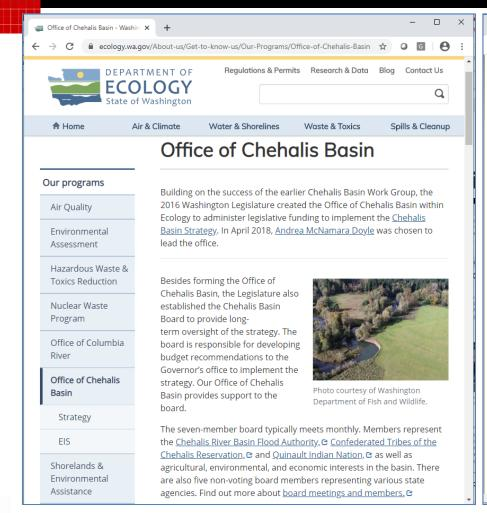
February 2020



• Town of Bucoda



"Office of Chehalis Basin"



εz	Depa	rtment	of Ecology - Commit 🗙	+				-	-	Ц	×
←	\rightarrow	G	ezview.wa.gov/si	e/alias_1962/37068/chehalis	_basin_board.aspx (Q	☆	٥	G	Θ	:

Chehalis Basin Board

Chehalis Basin Board meetings

The Chehalis Basin Board usually meets the first Thursday of every month.

The Chehalis Basin Board's next scheduled meeting is on February 6, 2020 at the Chehalis Tribal Gathering Center (map to location). All meeting materials are posted below. Meeting summaries will be posted once they have been approved by the Board, typically after the following meeting.

Voting Members				
Name	Term Date	Appointing Authority	Phone	E-mail
Harry Pickernell	Appointment November 2018	Confederated Tribes of the Chehalis Reservation	360-273-5911	pickernell@ecy.wa.gov
Edna Fund	July 2017-June 2020	Chehalis River Basin Flood Authority	360-740-1120	fund@ecy.wa.gov
Jay Gordon	July 2019-June 2023	Chehalis River Basin Flood Authority	360-482-3485	gordon@ecy.wa.gov
Tyson Johnston	Appointment June 2017	Quinault Indian Nation	360-276-8211 ext. 1855	johnston@ecy.wa.gov
Steve Malloch	July 2019-June 2023	Office of the Governor	206-818-0482	malloch@ecy.wa.gov
Vickie Raines, Chair	July 2017-June 2020	Chehalis River Basin Flood Authority	360-249-3731	raines@ecy.wa.gov
J. Vander Stoep	June 2017-July 2020	Office of the Governor	360-748-9281	vstoep@ecy.wa.gov
Ex Officio Members				
Name	Designation Date	Agency	Phone	E-mail
Michael Garrity	March 2019	Department of Fish and Wildlife	360-902-8113	Michael.Garrity@dfw.wa.gov
Stephen Bernath	June 2017	Department of Natural Resources	360-902-1028	stephen.bernath@dnr.wa.gov
Bart Gernhart	November 2018	Department of Transportation	360-905-2012	GernhaB@wsdot.wa.gov
Stu Trefry	June 2017	Washington State Conservation Commission	360-584-5213	strefry@scc.wa.gov
Gordon White	July 2017	Department of Ecology	360-407-6977	gordon.white@ecy.wa.gov

Office of Chehalis Basin staff contacts:

Director: Andrea McNamara Doyle Email: andrea.doyle@ecy.wa.gov Phone: 360-407-6548

Executive Assistant: Cindy Bradley Email: cindy.bradley@ecy.wa.gov Phone: 360-407-7674

Principal Planner: Chrissy Bailey Email: chrissy.bailey@ecy.wa.gov Phone: 360-407-6781



2007 Storm -- \$938M Basin-wide damage, \$300M lost economic activity (WA).



Exit 77 (I-5) in Chehalis STEVE RINGMAN / SEATTLE TIMES



City of Centralia STEVE RINGMAN / SEATTLE TIMES



← Photos Source: LEWIS COUNTY, **DIVISION OF EMERGENCY** MANAGEMENT



MIKE

AP

State Route 6, West of Adna

SALSBURY /

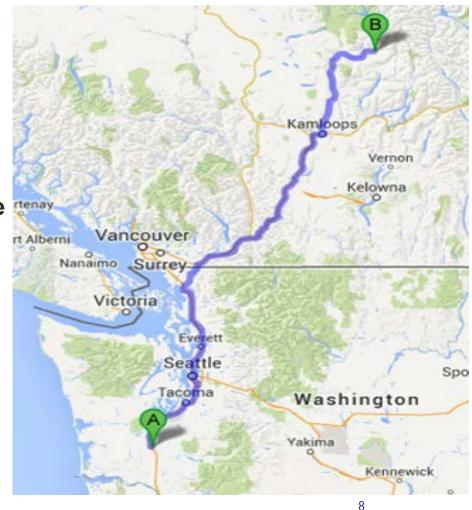
2007 Flood -- I-5 and Hwy 507 Interchange looking South.



City of Centralia and I-5 STEVE RINGMAN / SEATTLE TIMES



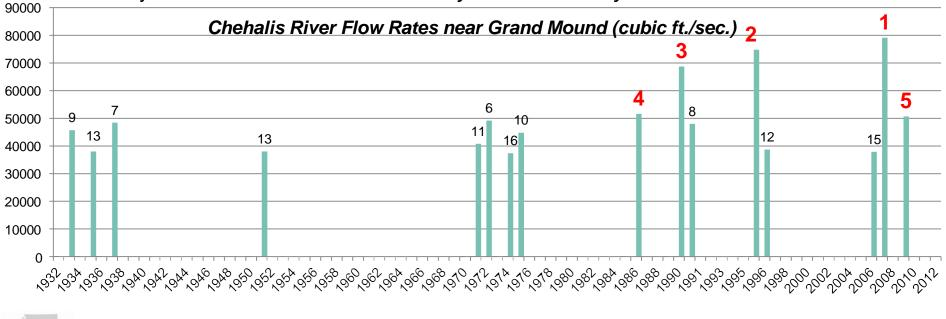
- 289,983 acre feet of measured water (12/03-08/2007).
- Equivalent to covering roadway between Chehalis and North of Kamloops with 1 foot of water 1-mile wide or covering ...
 - 80% of Kitsap County.
 - 69% of Clark County.
 - 59% of Thurston County.





Ranked high flow events (1932 - 2012) ...

- □ I-5 closed 1990, 1996, 2007, 2009.
- □ Five largest events since 1986 -- Frequent floods are getting worse and damage is increasing . . .
- □ 100 year flood estimate -- Increased by 33% in last 30 years.






- Chehalis is the second largest river basin in the state, rich in natural resources . . .
- Salmon populations are substantially below historic levels.
- Chehalis River and tributaries face significant water quality issues.



Upper Chehalis (5/31/2010) JAMES E. WILCOX / WILD GAME FISH CONSERVATION INTERNATIONAL



www.chehalisbasinpartnership.org



Salmon-habitat potential

Species	Current Spawner	Habitat Degradation
Spring Chinook Salmon	2,300	78%
Fall Chinook Salmon	24,317	45%
Coho Salmon	42,000	69%
Winter-run Steelhead	8,700	44%

Source: Chehalis Basin Strategy: Reducing Flood Damage and Restoring Aquatic Species; Pe Ell Public Meeting; 10/14/2014; Page 13;

https://www.ezview.wa.gov/Portals/_1492/images/Pe%20Ell%20Meeting%2010%2014%2014.pdf.



Solution = Basin-wide Approach

Action-oriented. Multi-phased Approach

- 1. Basin-Wide Relationships
- 2. Hydraulic Understanding
- 3. Master Strategy (Game Plan)
- 4. Large Capitol Projects
- 5. Small-Scale Local Projects
- 6. Local Floodplain Management
- 7. Restore Salmon and Aquatic Species
- 8. Early Flood Warning
- 9. Outreach, Education and Communication

hundreds of studies-broad agreement is building on a comprehensive strategy to reduce flood damage, restore salmon populations, and support the prosperity of communities in the Chehalis Basin. The problems in the Chehalis Basin are real and action is being taken no to protect communities and restore aquatic species. Frequent Floods Are Getting Worse and Damage is increasing, the low ingest foods to the checkle steer's where here increased during the and 10 years, making removing the zing in party flows and jumps, politicitating mode, and zings, and in the second lines and will be an exclusion share which from the lines here it's when get medicated specifices increases in second soft only classical and excert some froot eas actor estimates that and the second se ts increases in seek flood levels over the next century, and a recent ber oods will exceed \$3.5 billion in the next 100 years if no action is taken. Salmon Populations Are Seriously Degraded and Continue to Decline. The natural resources of the Cheholis Basin have supported Nativ mentations for containes and construct to provide value to both the tribs and on tribs, people of the Bosh. The Chencils Basin supports live species of or end many-enancement operation and loss, its failing the most diverse distinguishers in Webington State, All of these species are intificantly demand with salence conditions at 156-256 of their later web, it is seen appriche that the current traiscours, counted with the potential tte of dimate change, would lead to ande secred Species Act listing an cultural losses for tribal, commontolal and representional fishers. Inducing the complete loss of Soring ra-

Chehalis Basin Strategy: Reducing Flood

Damage and Restoring Aquatic Species

For the first time-after over a century of catastrophic floods and

Changing the History of Inaction. For a most (00 years, there has been a follow to meaning) a year mobilems of our school the fixed ray and significant degreent on of equatic species in the Orientia funit. See 306 statistical sole-that exponents address flood do note have been convected, with no real charter with new. The Cherolis line that in lood /4 thority has facilitated air umber of construction projects to reduce flood denerge and more are on the way. 1/2/015

Implementing a Comprehensive, Integrated Approach for Fish and Floods, $M_{\rm H^{-1}}$ we view value of the patient and the flood sector of the patient of the comprehensive flood sector of the comprehensive flo A concrete floop retention dam on the upper Chahalis River, paired with improvements to the Chanalis Centralia

Municipa Airport Levec.



or not a point means and in matuation content to "of prooping server Again 2016 public working and formal addition remover to "of or the part Hitdocaner" A content of their regular opportunities for participrodesment in all aspects of the work of the provided mattae years.

development of a programmatic bill will provide trians, agencies, stancho dem, and other interacted as they systematic forum in which to available the alternatives to meet filed damage reduction and restantion goal is The ES will also "if them the Wark Group as they make their restance for commendatives to the Generice"





1. Basin-Wide Relationships

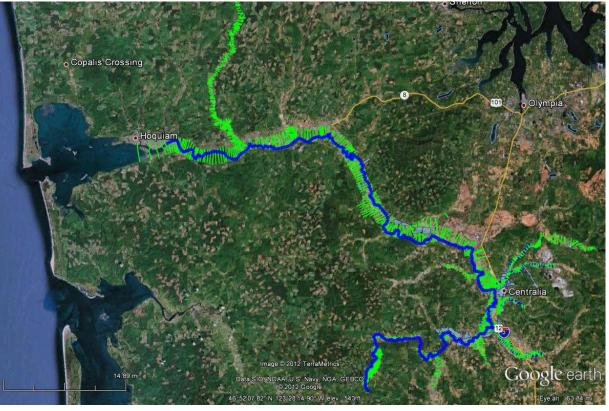


2. Hydraulic Understanding

- Science-based model -- To inform decision-makers on hydraulic effects of potential flood relief options (at basin-wide and localized scales).
- 108 miles -- Mouth of Chehalis River upstream to Pe Ell (108 miles).



FLOOD AUTHORITY



2. Hydraulic Understanding

Example: Basinwide effects analysis (Source: Chehalis Basin Strategy: Reducing Flood Damage and Restoring Aquatic Species; Pe Ell Public Meeting; 10/14/2014; Page 51;

https://www.ezview.wa.g ov/Portals/ 1492/images /Pe%20Ell%20Meeting%2 010%2014%2014.pdf.)

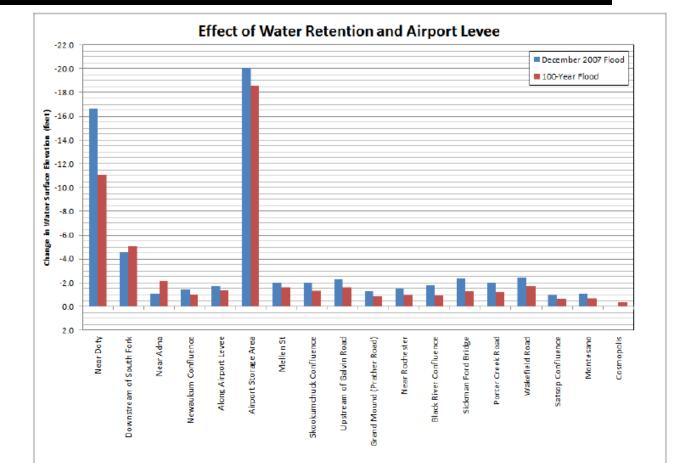


Figure 2: Predicted Changes in Water Surface Elevations from Water Retention and Airport Levee



February 2020

15

THE CHEHALIS BASIN STRATEGY

Reducing Flood Damage and Enhancing Aquatic Species

For 80 years, little has come from efforts to reduce flood damage in the Chehalis Basin. Now, for the first time, there is a broadly-supported, Basin-wide process that is implementing long-sought local projects and leading to a comprehensive strategy to address flooding, while at the same time enhancing aquatic species across the Chehalis Basin.



CHEHALIS BASIN STRATEGY Governor's Chehalis Basin

Work Group

3. Master Strategy (Game Plan)

Evolution (2008 to present):

Flood Authority \rightarrow Governor's Workgroup \rightarrow Office of Chehalis Basin.

Key Elements:

- 1. Evaluation, implementation of Large Capital Projects:
 - o Flood Retention Dam on upper Chehalis River.
 - o Airport Levee Improvements.
 - North Shore Levee in Aberdeen, Hoquiam.
- Basin-wide <u>Aquatic Species Restoration (100+ miles spawning/rearing habitat)</u>.
- 3. Local Flood-Damage Reduction Projects.
- 4. Local <u>Flood-Proofing</u>, including raising homes, CRS actions, local ordinance improvements, etc.
- Costs/Benefits: Cost = \$500-600M; Benefit = \$720M (100 yrs.); No Action = \$3.5B (100 yrs.).





on Floodina





Aberdeen Proposed Northside Dike/Levee



4. Large Capitol Projects

2013-15:

- Technical team developed baseline knowledge on safety, feasibility of <u>Flood Retention</u>
 <u>Dam</u> alternatives -- field visits, site and design considerations, world-wide research, etc.
 - Permanent reservoir (w/ fish passage) or Run-of-the-river (no permanent reservoir).
 - Roller compact concrete or Earthen fill.
 - Flood-control only or Multi-purpose.
- □ WSDOT evaluated <u>I-5 Protection</u> alternatives -- levees, walls, raise road, etc.

2015-17:

- □ Formal environmental review (Programmatic EIS) was conducted to evaluate alternatives.
- 2017-19:
 - □ CBFCZD Project-level EIS starts.
- 2019-21:

CBFCZD Project-level EIS continues.







5. Local Projects (Basin-wide)

2012 Sup Capital Budget:

\$5.0M

2013-15 Capital Budget:

\$10.7M

2015-17 Capital Budget:

\$15.7M

2017-19 Capital Budget:

\$9.6M

2019-21 Capital Budget:

- \$6.3M
- 26 complete
- 10 underway
- \$46.7M State (2012-21)
- \$10.8M Local (2012-21)



- ~2-4 years to design, permit, construct.
- 2. Protect people, property, infrastructure.
- 3. Improve readiness, response, resiliency.
- 4. Completed examples:
 - Drinking Water (Boistfort, Bucoda).
 - Wastewater (Montesano, Pe Ell).
 - Emergency Response (Grays Harbor County, Chehalis-Centralia Airport).
 - Regional Economic Infrastructure (Montesano).
 - Community Protection (Adna, Bucoda, Centralia, Chehalis, Chehalis Tribe, Oakville).
 - Flood Warning Infrastructure (Basin-wide).
- Typical funding phase = \$250K to \$2M.

Construction, Complete

Construction, Incomplete Plan/Study/Tool, Complete

Plan/Study/Tool, Incomplete

www.ezview.wa.gov/chehalisbasinlocalfloodreliefprojects

Local Projects (2012-21)

www.ezview.wa.gov/chehalisfloodauthority

Contact: Scott Boettcher; Staff, Chehalis River Basin Flood Authority; 360/480-6600; scottb@sbgh-partners.com

B

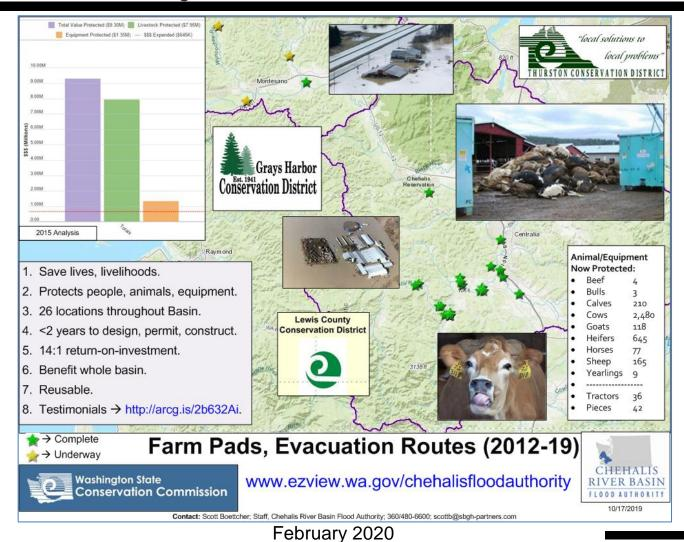


non Oreal

Olympia-

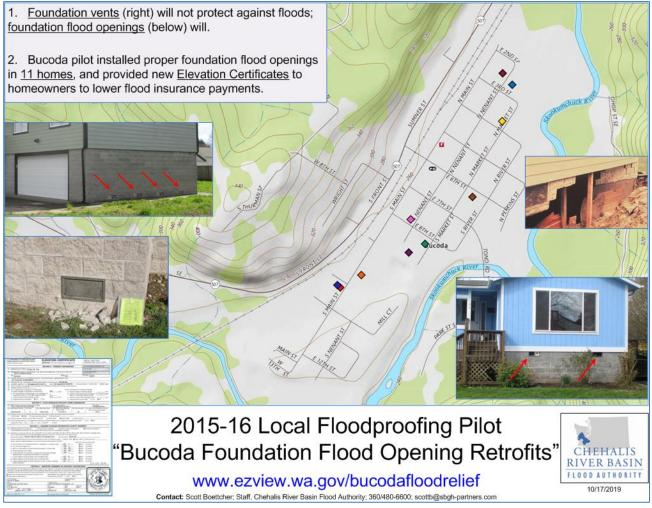
D Chtralia

5. Local Projects (Farm Pads)





6. Land Use, Floodplain Management (Floodproofing Pilot)





7. Restore Salmon and Aquatic Species

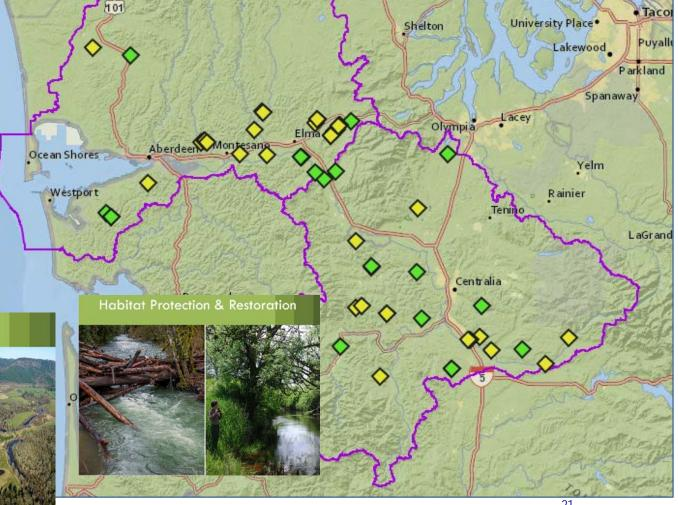
Correcting Fish Barriers



Results so far (2019) . . .

- 23 Complete (\$3.8M)
- 31 Underway (\$7.9)







7. Restore Salmon and Aquatic Species

Other Fish and Aquatic Species







Olympic Mudminnow

6, 900 0000





February 2020

Oregon Spotted Frog





8. Early Flood Warning

- www.chehalisriverflood.com
- Front-facing website.
- Data collection, data synchronization.

Dashboard

RIVER BASIN

Map

O Wynopchee River at Montesano. WA

FLOOD AUTHORITY

Looking upriver from Montesano WWTP

> C

 Improved forecasting, earlywarning.

📧 Sites 🔛 News 🥢 Dashboards 🔲 Bookmari

■ chehalis.onerain.com/dashboard/?da... Q.



February 2020

0

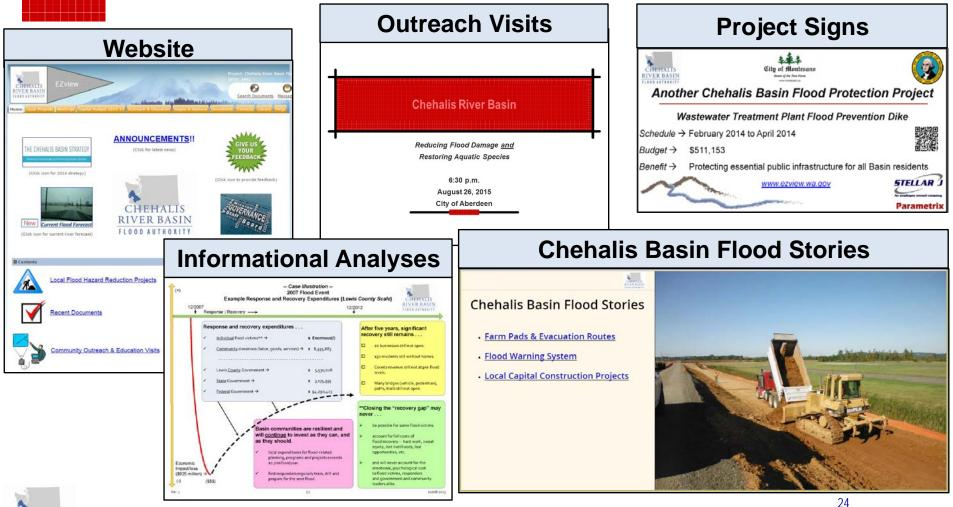
1

1

Looking upriver at Mellen Street bridge

A Chabalis River at Controlia W/

9. Outreach, Education and Communication





9. Outreach, Education and Communication









Doty USGS



Clearing Mud in Curtis, WA STEVE RINGMAN / SEATTLE TIMES





Curtis, WA, Aftermath of 7 Feet of Water STEVE RINGMAN / SEATTLE TIMES





Chandler Road Bridge near Doty, WA STEVE RINGMAN / SEATTLE TIMES













I-5 Under Water BRUCE ELY / OREGONIAN

FLOOD AUTHORIT



Chehalis, WA STEVE RINGMAN / SEATTLE TIMES









Jackson Street, Centralia, WA STEVE RINGMAN / SEATTLE TIMES





I-5 Under Water BRUCE ELY / OREGONIAN





Photos Source: WSDOT


















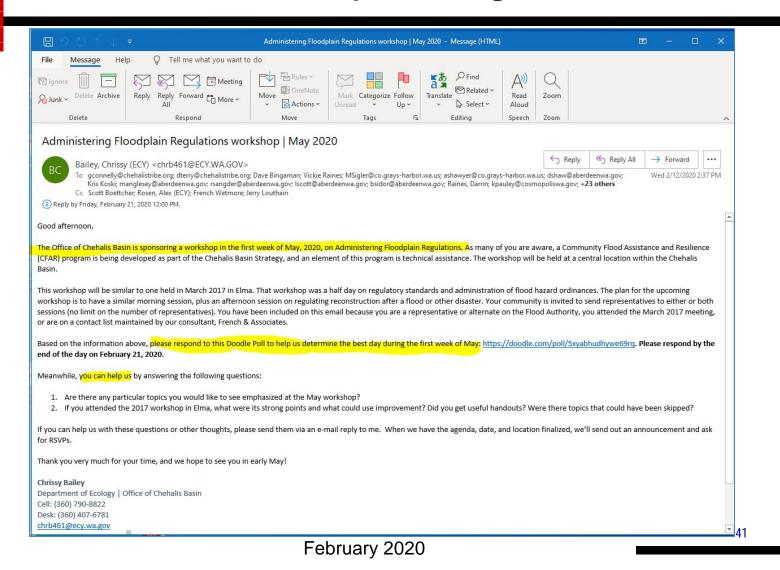


Wakefield Road,

GREG GILBERT / SEATTLE TIMES

Elma, WA

What's Next – Floodplain Regulations



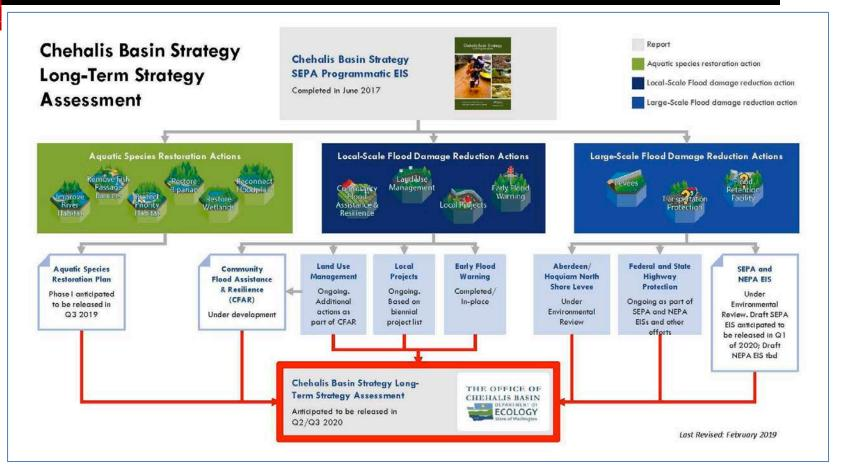


What's Next – Draft EIS

□ 9 0 ↑ ↓		the Draft State Environme	ental Review of the Pr	oposed Chehalis	River Basin Flood I	Damage Redu	ction Projec	t - Message (P	lain Text)	函 —	
File Message Hel	lp Q Tell me what you want to	do									
S Ignore Delete Archive	Reply Reply Forward C More ~	Move	Mark Categorize	Follow Up ~	Slate ► Select ~ Editing	Read Aloud	Q Zoom Zoom				
	coming Dates for the Dra				-			in Flood [Damage R	eduction	Project
	c <diane.butorac@ecy.wa.gov></diane.butorac@ecy.wa.gov>		nema nevie	or the ri	ioposed en		ver bus		Reply All	→ Forwa	- îr-
	PAEIS@LISTSERV.ECOLOGY.WA.GOV									Tue 2/4/	2020 9:29 A
o There will be mult o Detailed informati o All comments (onl The comment period has b Ecology plans to hold two o March 31, 2020 at o April 2, 2020 at Mar	20, the draft state EIS will be availabl iple ways to provide your comments ion on how to provide comments will ine, by mail, or at public hearings) wi been extended and will be open for 6 public hearings with open houses: Centralia College. ontesano High School. e open house begins at 5:00 pm with	– online using a comme be available on Februa I be considered equally 1 days—from Thursday	ent form, by mail, a ry 27th. r. , February 27 throu	ugh Monday, A	pril 27, 2020.	ll be taken fr	rom 6:00 p	m through 8:3	30 pm.		
	ailable on Ecology's webpage (<u>https:/</u> egy.com/eis/sepa-process/).	/ecology.wa.gov/Abou	t-us/Get-to-know-u	is/Our-Program	ns/Office-of-Che	halis-Basin/I	EIS) and th	e Chehalis Bas	sin Strategy SE	PA EIS webpa	ge
Thank you.											
	**********		##								
	HEHALISSEPAEIS list, click the followi gov/scripts/wa-ECOLOGY.exe?SUBEE	• • • • • • • • • • • • • • • • • • •	<u> </u>								
and (1981)		-					•				42
		Feb	oruary 2	020							14



What's Next – Long-Term Strategy



https://www.ezview.wa.gov/DesktopModules/Documents2/View.aspx?tabID=37068&alias=1962&mid=70



<u>197&ItemID=8343</u>

What's Next – 2021-23 Local Projects Solicitation

📴 2019-21 Local Projects Recruitme 🗙 🛛 🕂

← → C ezview.wa.gov/site/alias_1492/37282/2019-21-Local-Projects-Recruitment-Process.aspx

2019-21 Local Projects Recruitment Process

Date: 6-12-2018

Updated: 6-27-2018

The Chehalis River Basin Flood Authority is pleased to initiate a call for 2019-21 local projects. The following website provides access to downloadable versions of the 2019-21 recruitment form as well a schedule of key dates and further contact information. This website will be updated in the weeks and months ahead as the local project review/consideration process proceeds. Updates to this website will be communicated via the Flood Authority's master distribution list. Please periodically check-back as well. Lastly, as questions are raised through the local review/consideration process answers to those questions will be posted here for all to see.

I. Recruitment Form:

Download Microsoft Word version of 2019-21 local projects recruitment form --> Click <u>here</u>. Download Adobe PDF version of 2019-21 local projects recruitment form --> Click <u>here</u>.

II. Recruitment Schedule -- Significant Key Dates:

June 12, 2018	Flood Authority posts/distributes FINAL 2019-21 local project recruitment request.				
July 3, 2018	Project sponsors submit proposals no later than 5:00 p.m., Tuesday, July 3, 2018 to Scott Boettcher, <u>scottb@sbgh-partners.com</u> .				
September 20, 2018	Flood Authority reviews/discusses PRELIMINARY DRAFT LIST of ranked/prioritized local projects.				
October 4, 2018	Chehalis Basin Board reviews/discusses DRAFT LIST of ranked/prioritized local projects.				
October 18, 2018 (SPECIAL MEETING)	Flood Authority reviews/discusses/recommends FINAL LIST of ranked/prioritize local projects.				
November 8, 2018	Chehalis Basin Board reviews/discusses/approves FINAL LIST of ranked/prioritized local projects.				

https://www.ezview.wa.gov/site/ali as 1492/37282/2019-21-Local-Projects-Recruitment-Process.aspx



For Further Information . . .

Vickie Raines, Grays Harbor County Representative Chair, Chehalis River Basin Flood Authority Chair, Chehalis Basin Board 360/249-3731 vraines@co.grays-harbor.wa.us

Edna Fund, Lewis County Representative Vice-Chair, Chehalis River Basin Flood Authority Member, Chehalis Basin Board 360/740-1283 Edna.Fund@lewiscountywa.gov

Scott Boettcher Staff, Chehalis River Basin Flood Authority 360/480-6600 scottb@sbgh-partners.com

Chrissy Bailey Staff, Office of Chehalis Basin 360/407-6781 chrb461@ECY.WA.GOV



Key Links . . .

Key Organizations:

- 1. Chehalis River Basin Flood Authority -- www.ezview.wa.gov/chehalisfloodauthority
- 2. Office of Chehalis Basin -- <u>https://ecology.wa.gov/About-us/Get-to-know-us/Our-Programs/Office-of-Chehalis-Basin</u>
- 3. Chehalis Basin Board -- https://www.ezview.wa.gov/site/alias__1962/37068/chehalis_basin_board.aspx
- 4. Chehalis River Basin Flood Control Zone District -- https://www.chehalisriverbasinfczd.com/
- 5. Chehalis Basin Lead Entity -- http://www.chehalisleadentity.org/

Key Activity Areas:

- 1. Flood Warning System -- www.chehalisriverflood.com
- 2. Local Projects -- https://www.ezview.wa.gov/site/alias_1492/34489/local_projects.aspx
- 3. EIS -- https://ecology.wa.gov/About-us/Get-to-know-us/Our-Programs/Office-of-Chehalis-Basin/EIS
- 4. Long-Term Strategy --<u>https://www.ezview.wa.gov/DesktopModules/Documents2/View.aspx?tabID=37068&alias=1962&mid=70197&ItemID=8343</u>
- 5. Chehalis Basin Strategy -- www.chehalisbasinstrategy.com
- 6. ASRP -- http://chehalisbasinstrategy.com/asrp/
- 7. Flood Retention Facility (operation) --<u>https://www.dropbox.com/s/cnlkmoj3ftw06ag/Chehalis_Final_09.30.2019.mp4?dl=0</u> (visualization)

<u>Also</u> → Sign-Up for Email Gage Alerts -- <u>https://www.ezview.wa.gov/Portals/_1492/images/2019-</u> 20%20Flood%20Warning%20System%20Gage%20Alerts%2010-15-2019.pdf



Key Organizations . . .

Organizational Structure

Chehalis Basin Flood Control Zone District (FCZD)

Project sponsor and applicant for SEPA/NEPA EIS for Dam/Airport Levee

Aquatic Species Restoration Plan (ASRP) Steering Committee

Responsible for developing and revising the Chehalis Basin ASRP

Chehalis Basin Lead Entity

Recommends allocation of state and federal salmon recovery (SRFB) funding

Chehalis River Basin Flood Authority

Responsible for prioritizing and overseeing local flood-damage reduction projects

Office of Chehalis Basin (OCB)/ Chehalis Basin Board (CBB)

Charged to aggressively pursue implementation of an integrated strategy for long-term flood damage reduction and aquatic species habitat restoration.

The CBB consists of seven voting members:

- Governor's office (2)
- Chehalis Tribe (1)
- Nation (1)
- Flood Authority (3)
 State agency ex officio (5)

Basin Partners

The Office of Chehalis Basin and Chehalis Basin Board rely on local basin partners for input and participation in the development and implementation of a long-term strategy.

- Chehalis Fisheries Task Force
- Conservation Districts
- EDCs
- Farm Bureau
- Forterra
- Land Trusts
- Local Governments
- One-Voice
- Ports
- The Nature Conservancy
- Sustainable Salmon Partnership
- Wild Fish Conservancy

State and Federal Agencies and Tribes

- Confederated Tribes of the Chehalis Reservation
- Quinault Indian Nation
- National Oceanic and Atmospheric Administration
- Natural Resource
 Conservation Service
- Washington State Departments of: Ecology, Fish and Wildlife, Transportation, Natural Resources, Conservation Commission, Recreation and Conservation Office
- US Army Corps of Engineers
- US Fish and Wildlife Service





Thank You!

Note:

This Presentation is Available at

"Chehalis River Basin Flood Authority" Website

at www.ezview.wa.gov/chehalisfloodauthority.

Email Distribution Lists

Pat Anderson (Flood Authority)

Pat.Anderson@lewiscountywa.gov

Cindy Bradley (Office of Chehalis Basin)

Cindy.Bradley@ecy.wa.gov

