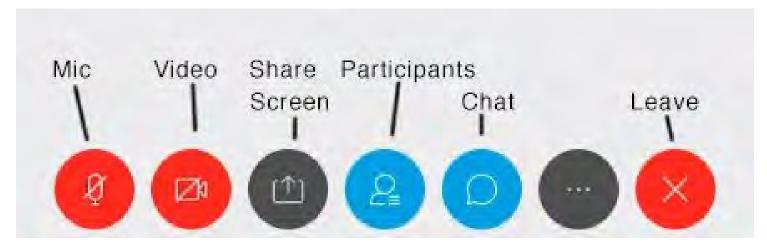


Resource Damage Assessment (RDA) Committee Meeting

- Please mute your microphone to reduce background noise
- Callers: dial *6 to mute and unmute
- Online attendees please use the mute button





Resource Damage Assessment Committee Meeting

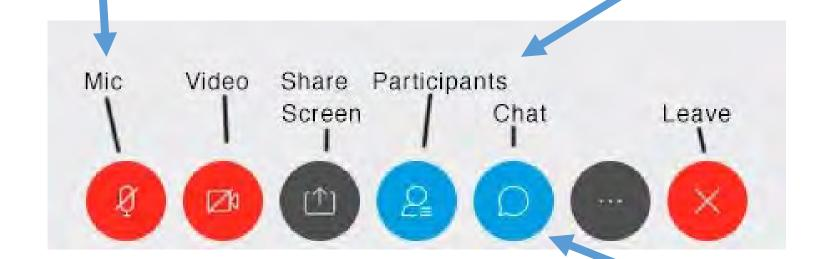
Geoff Baran

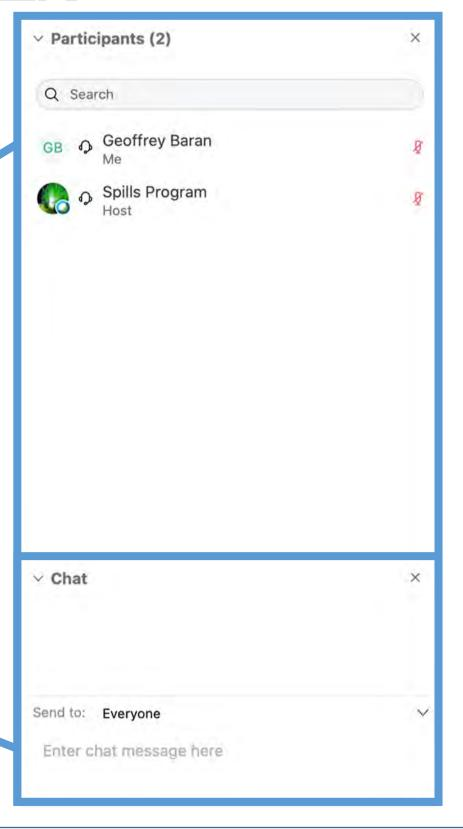
Chair, RDA Committee May 12, 2021



Welcome to WebEx


- Please mute your microphone to reduce background noise
 - Callers: dial *6 to mute and unmute
 - Online attendees please use the mute button







Welcome Roll Call Agenda Review



2 Introduction
Purpose, Goal, Objectives, Rules
Approval of Minutes

New Business
Preassessment Screenings

4 Old Business
Open case updates

Announcements
Anything else for the good of the order

Resource Damage Assessment Committee


















New Business

Preassessment Screenings




ERTS# 694576 R&P Logistics (Chandi Tranport)

November 25, 2019 spill into Coal Creek





ERTS# 694576



Preassessment Screening



ERTS# 694576 R&P Logistics/Chandi Transport

- Estimated spill to water volume: 118 gallons
- Oil Type: Diesel fuel
- Geographic Extent of Impacts: Coal Creek
- Volume of oil recovered: 87 gallons

January 8, 2020 Preassessment Screening

- Damages are not quantifiable at a reasonable cost
- Restoration or enhancement not technically feasible
- Compensation Schedule authorized

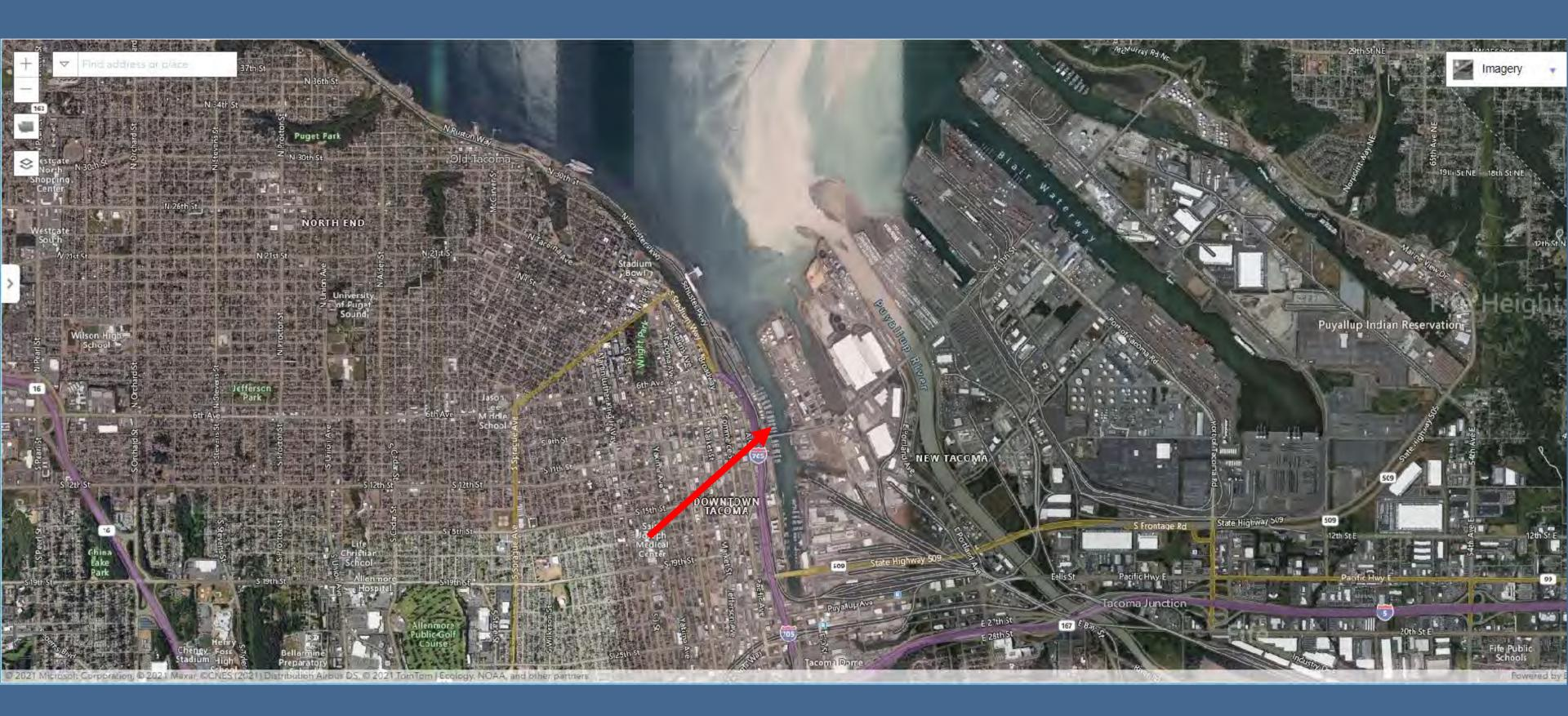



ERTS# 703850 P/C Tonic

February 11, 2021 spill into the Thea Foss Waterway









Ecology on scene











Preassessment Screening




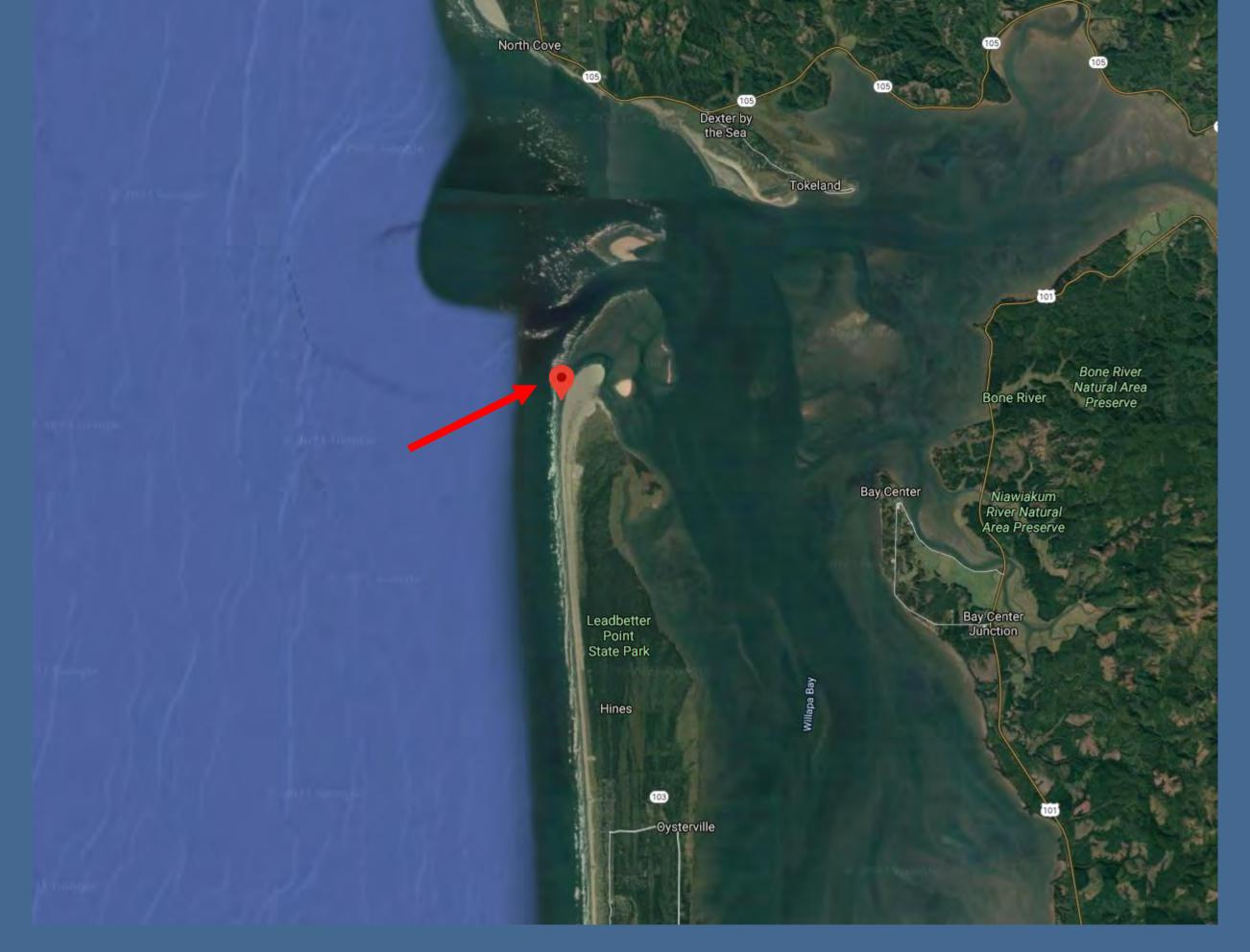
ERTS# 703850 F/V *Tonic*

- Estimated spill to water volume: As-yet-to-be-determined
- Oil Type: Diesel fuel
- Geographic Extent of Impacts: Thea Foss Waterway
- Volume of oil recovered: None

ERTS# 703911 F/V Terry F

February 13, 2021 spill into the Pacific Ocean





Spill Location



F/V Terry F in the surf



Deconstruction





Waste staged for removal

Preassessment Screening



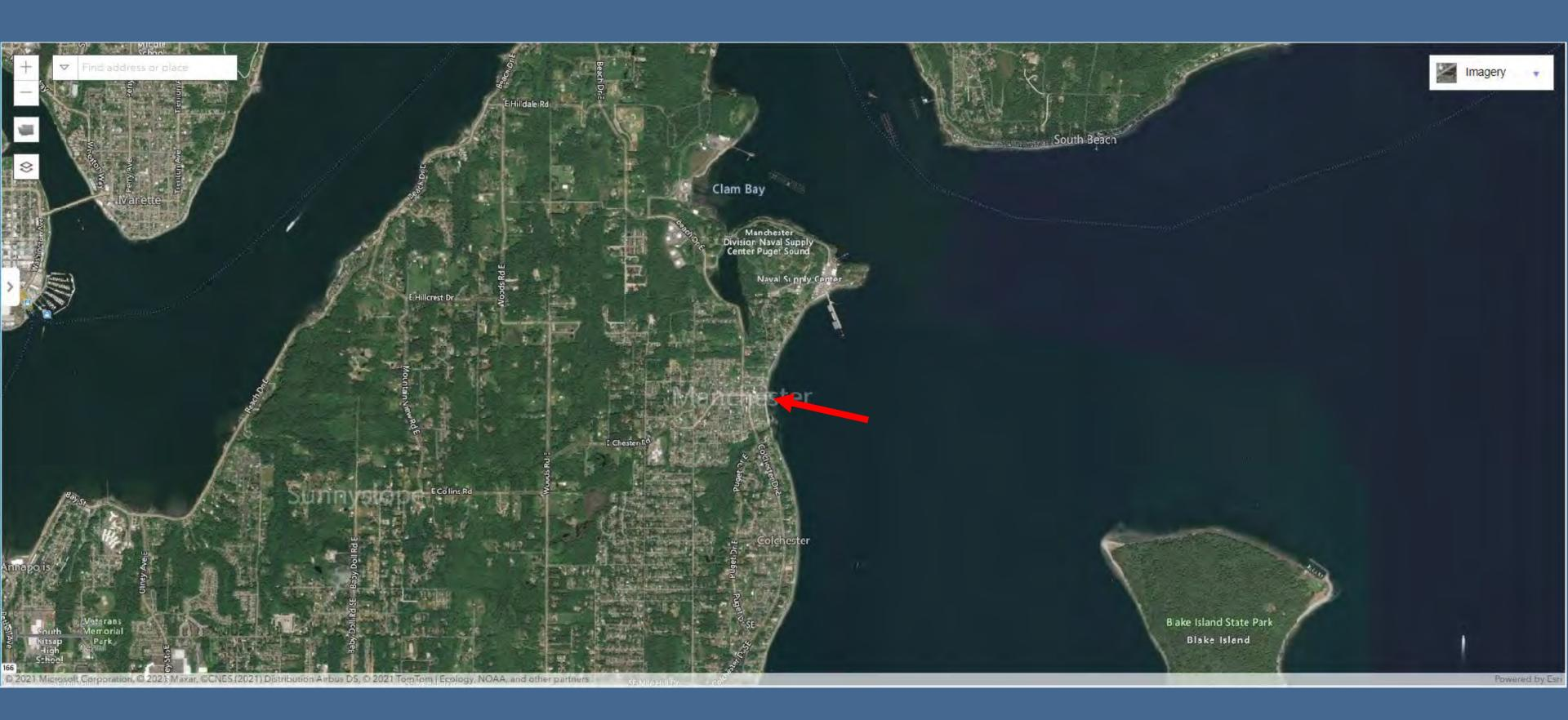
ERTS# 703911 F/V Terry F


- Estimated spill to water volume: 365 gallons
- Oil Type: Diesel fuel
- Geographic Extent of Impacts: Pacific Ocean near Leadbetter Point
- Volume of oil recovered: None

ERTS# 704339 P/C Quiet Time

March 8, 2021 spill into the Puget Sound








P/C Quiet Time




P/C Quiet Time





Gasoline sheen





Gasoline sheen



Preassessment Screening



ERTS# 704339 P/C Quiet Time

- Estimated spill to water volume: 32 gallons
- Oil Type: Gasoline
- Geographic Extent of Impacts: Puget Sound near the Manchester Public Boat Lunch
- Volume of oil recovered: None




Old Business

Open RDA case updates



ERTS# 658894 Winlock Warehouse Fire

August 18, 2015 spill into Olequa Creek



Damage Assessments Compared

NOAA NMFS Assessment

- Estimates total fry and smolt present in stream, assumes 100% mortality
- 115 adult fish equivalent
 - 40 coho
 - 75 steelhead
- \$450 per adult fish
 - Based on illegal take cost
- Total damages \$51,750

Compensation Schedule

- Four variables:
 - 1134 gallons spilled
 - Vegetable oil
 - Low acute toxicity, medium to high mechanical injury, low to mid environmental persistence
 - Spill location is Olequa Creek
 - Freshwater schedule based on habitat function
 - 991.5 gallons recovered
- Total damages \$77,704.45 (\$68.52 per gallon)



Spills Coastal Protection Fund Grant

Update



Timeline

	January 27	February 24	March 29	April 5	April 12	April 26
Application Period	•					
Screening and Evaluation						
CPF Steering Committee Ranking						
John Bernhardt Project Selection						
Award Negotiation						
Project Phase						

Announcements

- Ecology Spills Program Staffing Update
- Next regularly scheduled meeting:
 Wednesday, June 9, 2021

