


Resource Damage Assessment (RDA) Committee Meeting

- Please mute your microphone to reduce background noise Callers: dial *6 to mute and unmute
- button
- Online attendees please use the mute







Resource Damage Assessment Committee Meeting

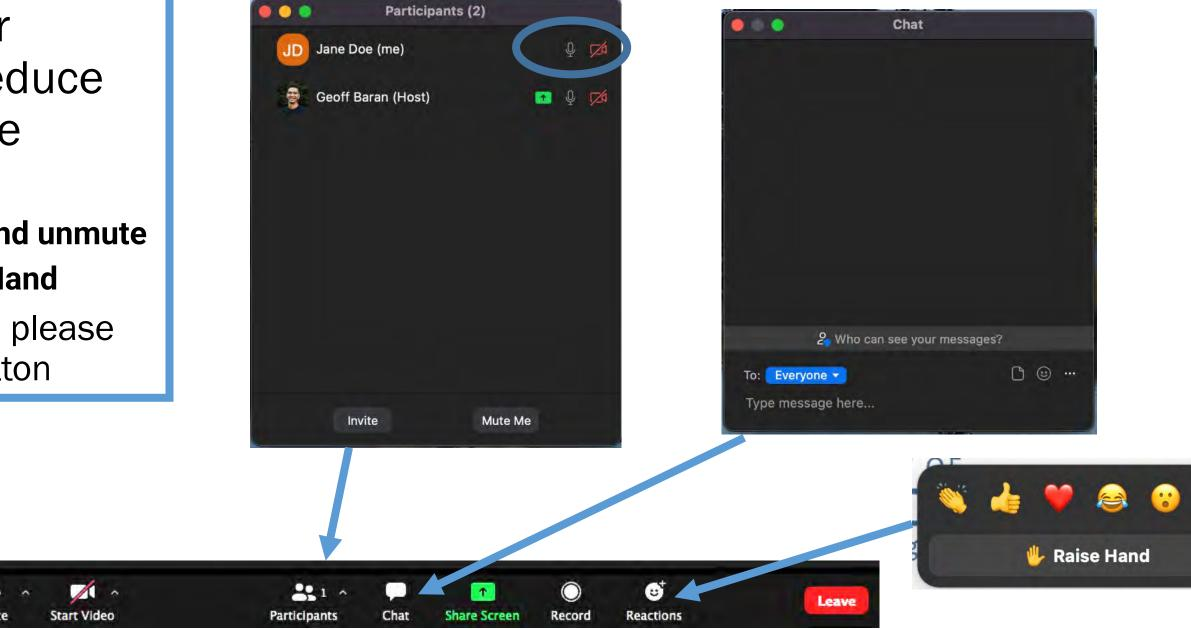
Geoff Baran

Chair, RDA Committee October 12, 2022



Welcome to Zoom

- Please mute your microphone to reduce background noise
 - Callers dial:
 - *6 to mute and unmute
 - *9 to Raise Hand
 - Online attendees please use the mute button





Welcome **Roll Call** Agenda Review



Roll Call, Agenda Review

Purpose, Goal, Objectives, Rules

New Business Preassessment Screenings

Open case updates

Announcements Anything else for the good of the order

Resource Damage Assessment Committee







New Business


Preassessment Screenings



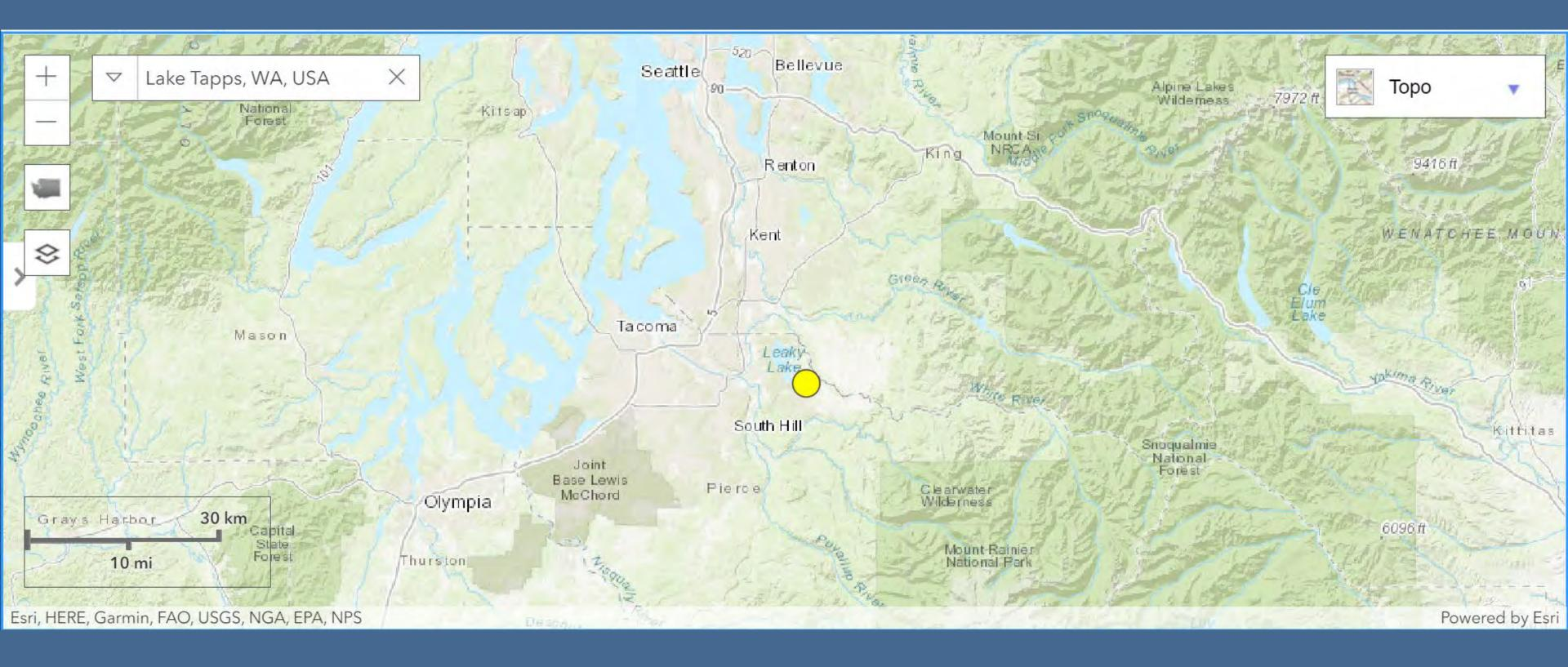
6

ERTS# 716126 Cascade Water Alliance

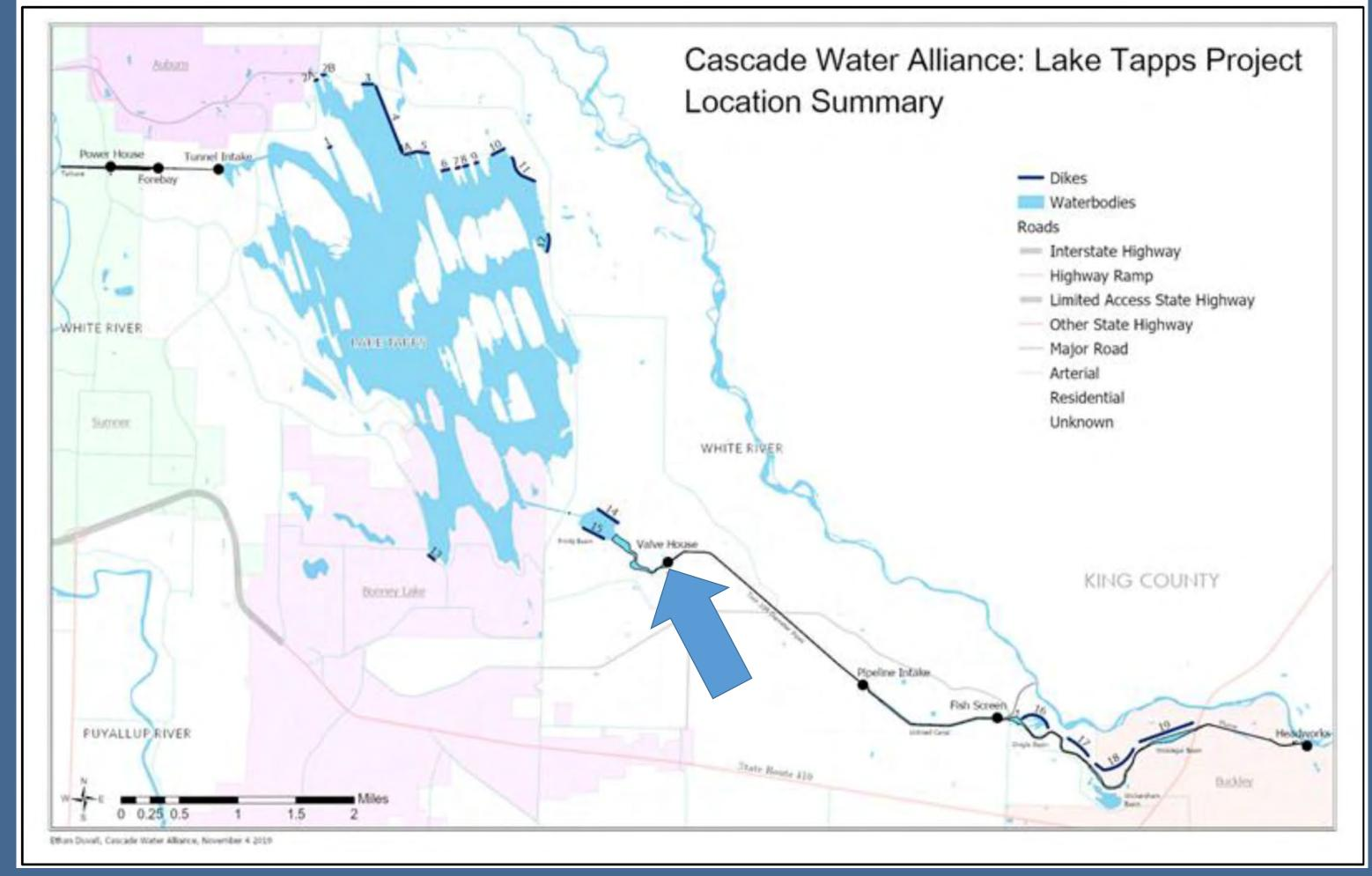
July 10, 2022 spill into Barkubein Basin













ERTS# 716126 Cascade Water Alliance





ERTS# 716126 Cascade Water Alliance







ERTS# 716126 Cascade Water Alliance



Preassessment Screening




ERTS# 716126

- gallons

Estimated spill to water volume: 35 gallons **Oil Type:** BioBlend lubricating oil (vegetable oil) Geographic Extent of Impacts: Barkubein Basin Volume of oil recovered within the first 24-hours: 27



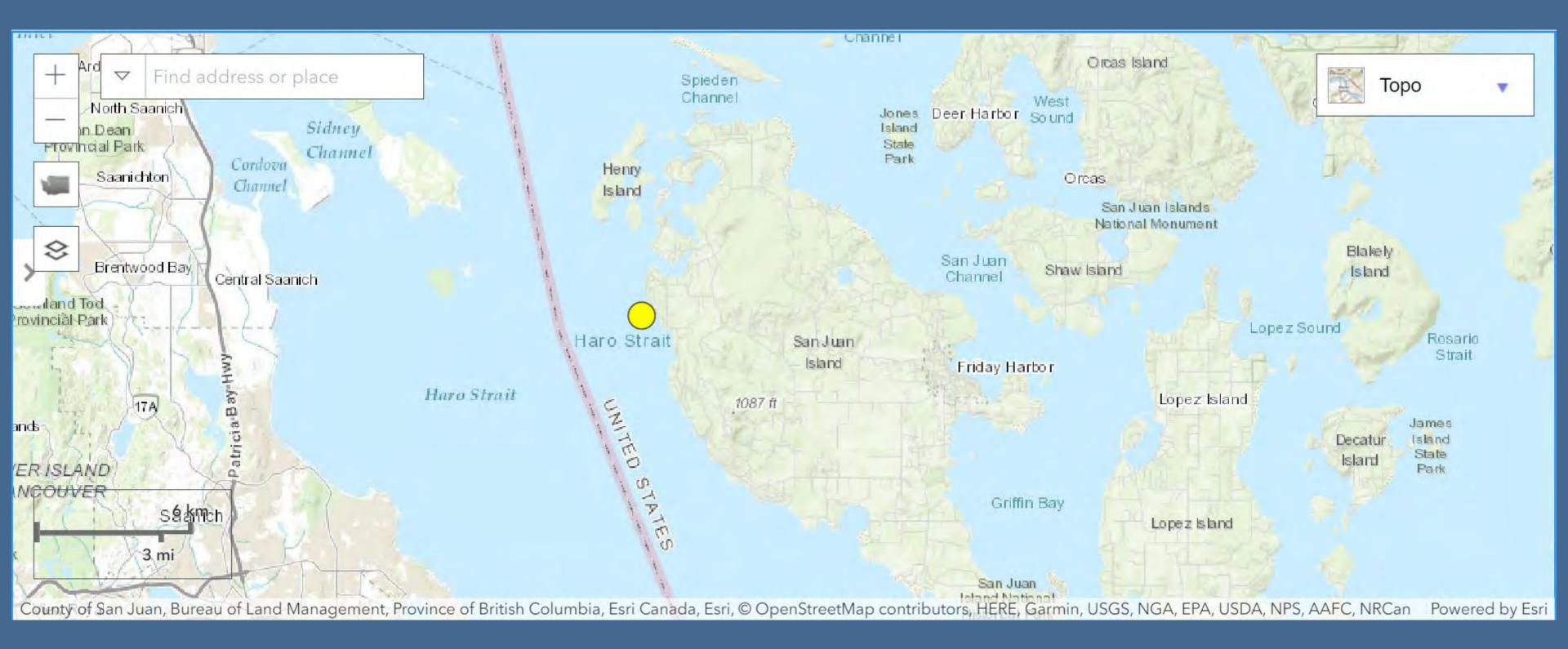
August 13, 2022 sinking and spill into Haro Strait

































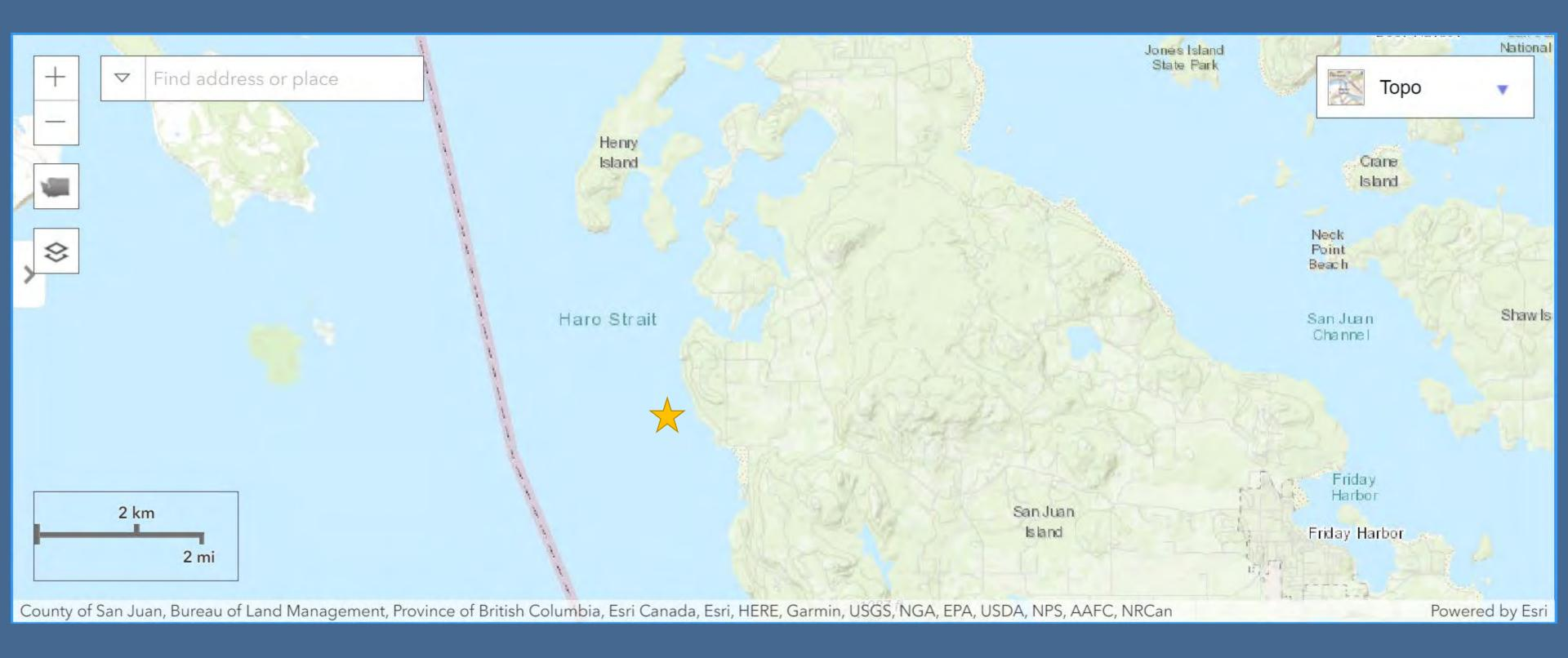
























Preassessment Screening



ERTS# 716940 F/V Aleutian Isle Estimated spill to water volume: 2,000 gallons


- **Oil Type:** Diesel fuel

Geographic Extent of Impacts: Haro Strait, Mitchell Bay Volume of oil recovered within the first 24-hours: None

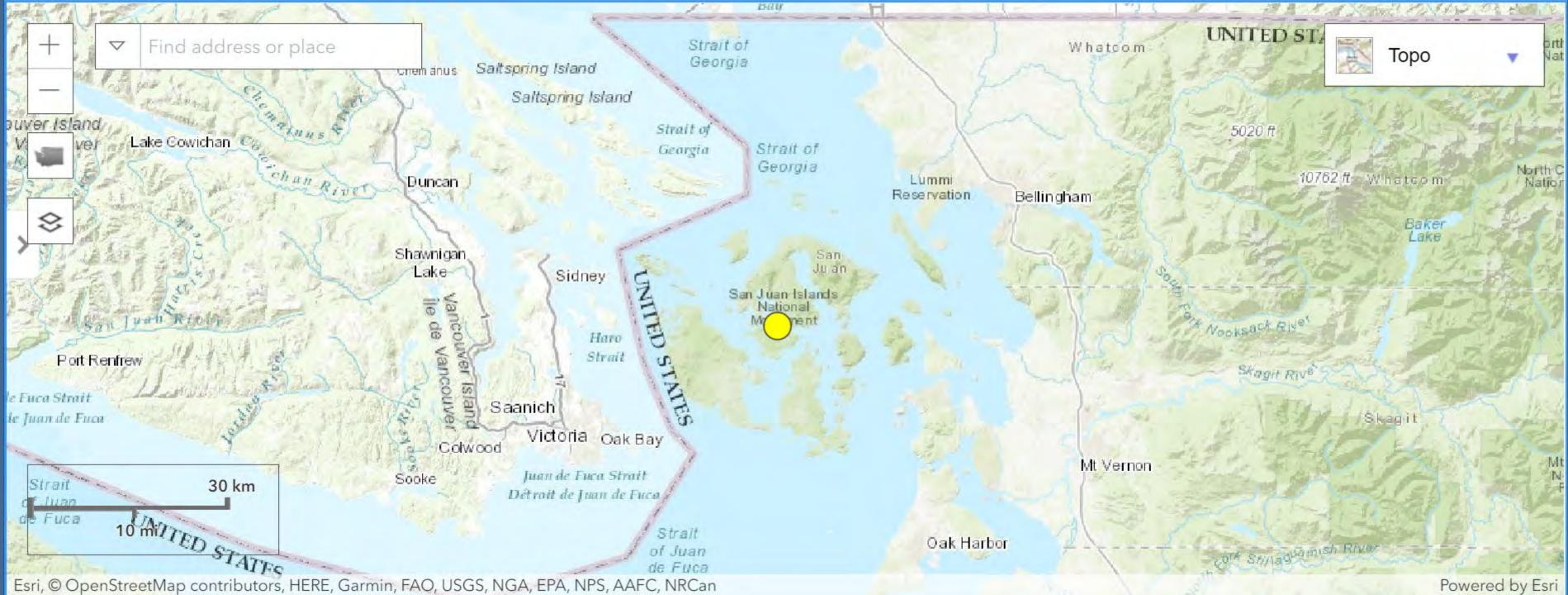


ERTS# 716642 M/V Sea Ray

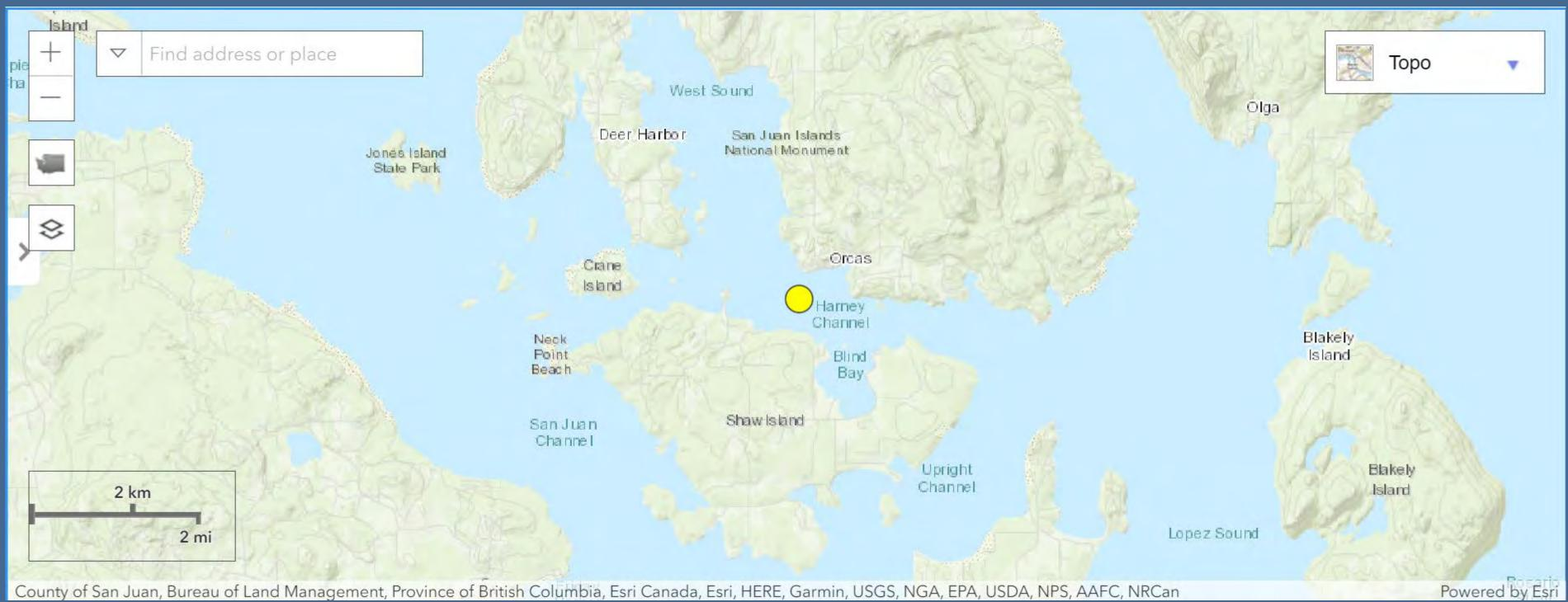
July 30, 2022 sinking and spill into Wasp Passage











County of San Juan, Bureau of Land Management, Province of British Columbia, Esri Canada, Esri, HERE, Garmin, USGS, NGA, EPA, USDA, NPS, AAFC, NRCan

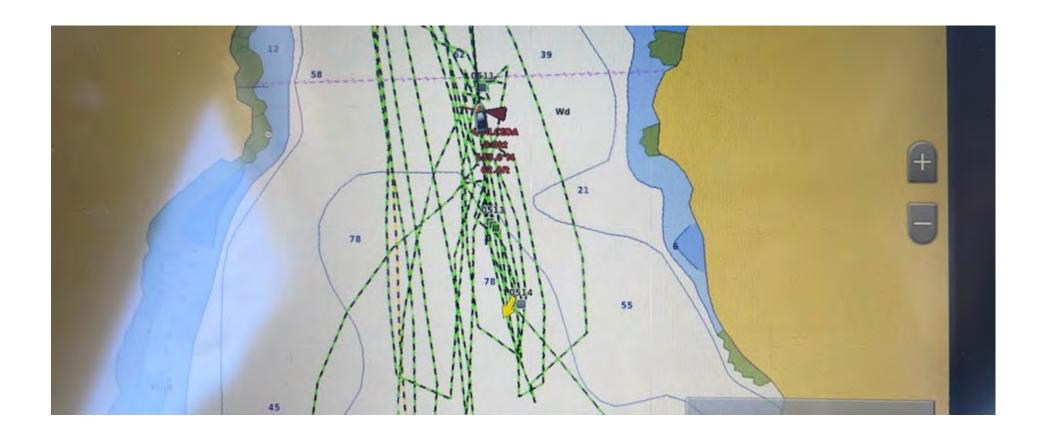


ERTS# 716642 M/V Sea Ray





Preassessment Screening



ERTS# 716642 M/V Sea Ray

- **Oil Type:** Diesel fuel


Estimated spill to water volume: 100 gallons

Geographic Extent of Impacts: Wasp Passage Volume of oil recovered within the first 24-hours: None

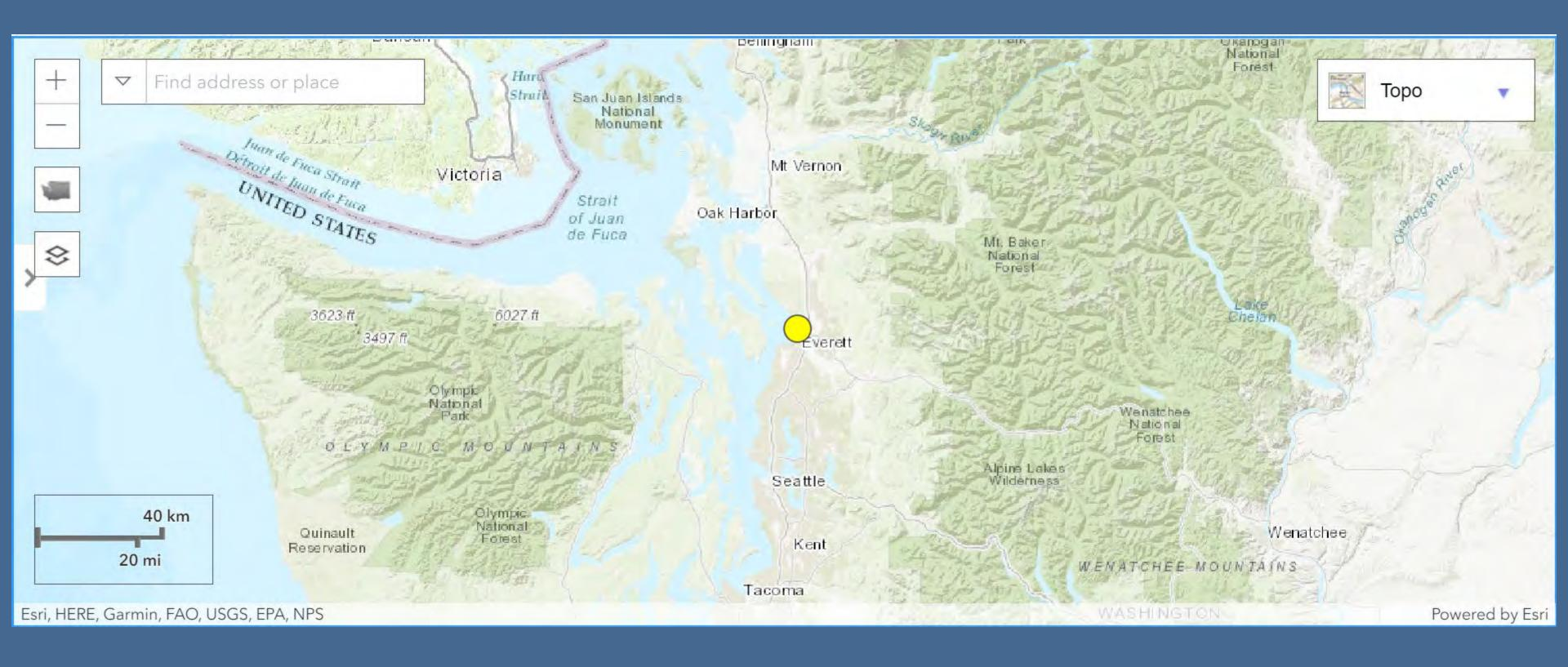


ERTS# 717265 Olsen vessel

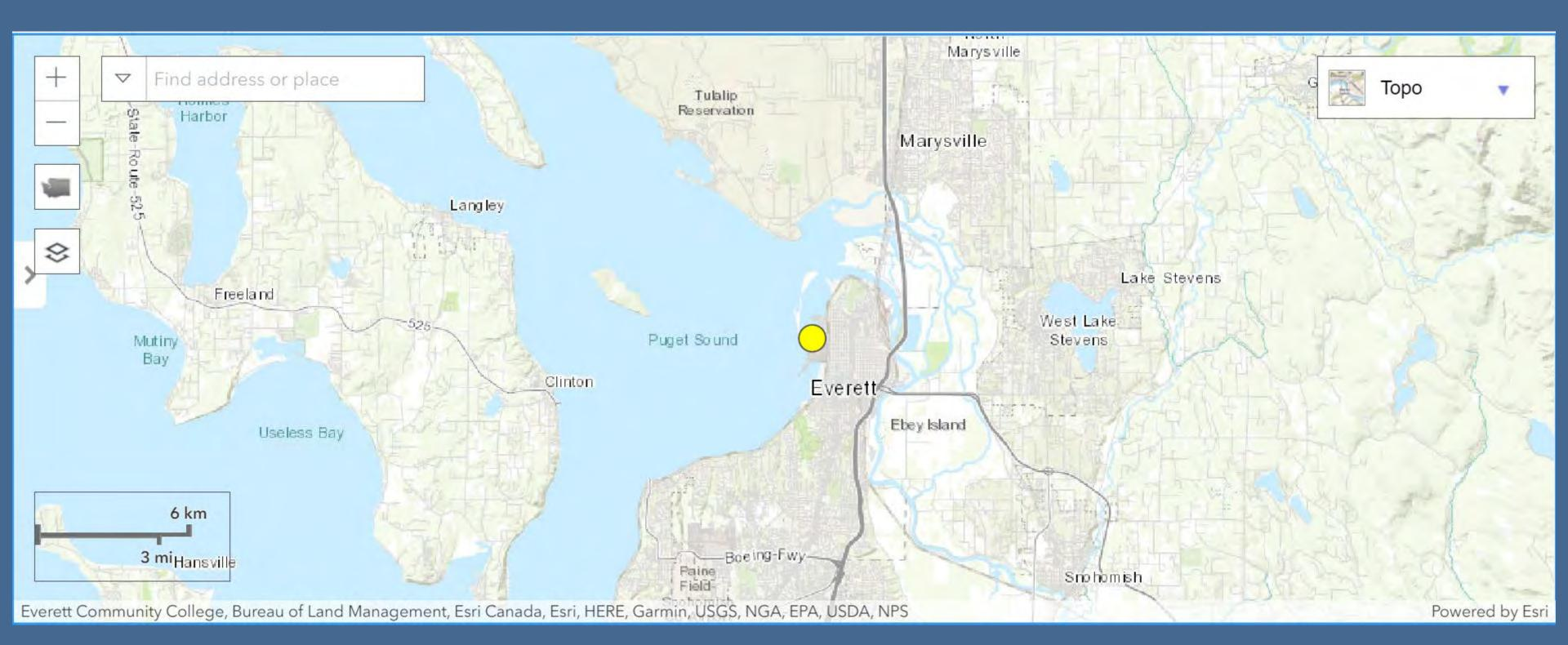
August 27, 2022 sinking and spill into the Swinomish River Channel, Puget Sound
















ERTS# 717265 Olsen vessel





ERTS# 717265 Olsen vessel







ERTS# 717265 Olsen vessel



Preassessment Screening




ERTS# 717265 Olsen vessel Estimated spill to water volume: 25 gallons

- Oil Type: Gasoline
- **Puget Sound**
- Volume of oil recovered within the first 24-hours: None
- Geographic Extent of Impacts: Swinomish Channel,

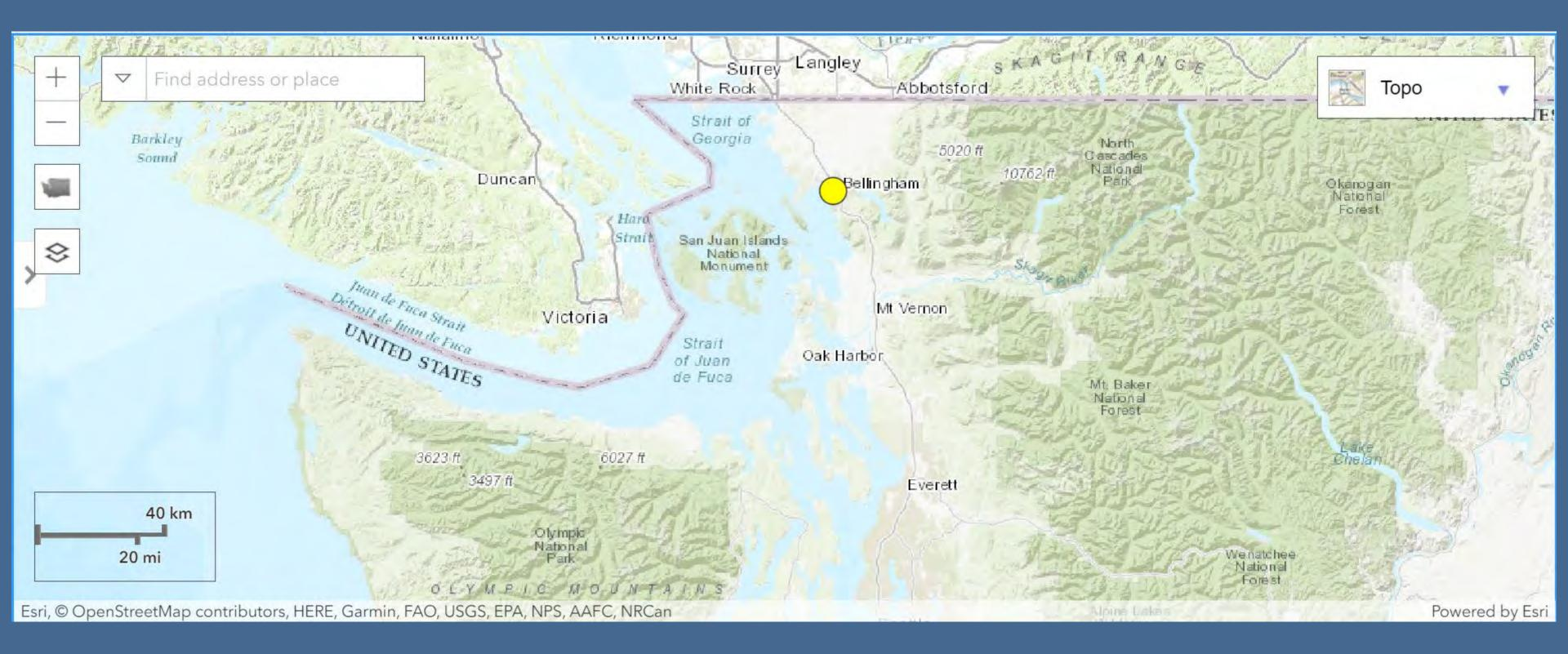


ERTS# 717317 F/V Golden North

August 30, 2022 sinking and spill into Bellingham Bay

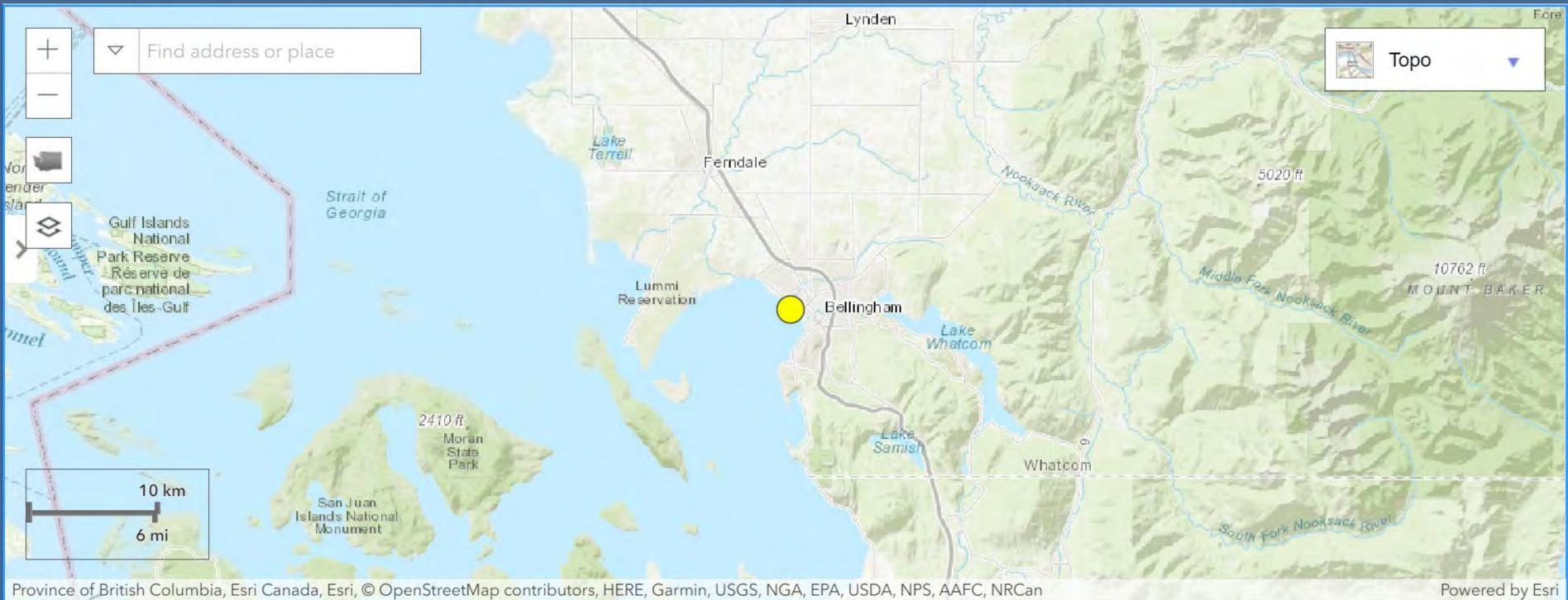







Spill Location





Spill Location





ERTS# 717317 F/V Golden North















ERTS# 717317 F/V Golden North



Preassessment Screening



ERTS# 717317 F/V Golden North Estimated spill to water volume: 35 gallons

- **Oil Type:** Diesel fuel
- gallons

Geographic Extent of Impacts: Bellingham Bay Volume of oil recovered within the first 24-hours: 10





Old Business

Open RDA case updates



Announcements

• Next regularly scheduled meeting: Wednesday, November 9, 2022

