Washington Coastal Marine Advisory Council

June 13, 2018

David Palazzi, DNR ALPS

Birdie Davenport, DNR Aquatic Reserves Program

Aquatic Resources Division

DNR is steward of over 2.6 million acres of state-owned aquatic lands

DNR manages lands for a balance of public benefits

Aquatic Land Leasing, Wildstock Geoduck, Derelict Vessel, Creosote Piling, Nearshore Habitat Restoration, Aquatic Reserves







Damon Point Planning and Restoration



Cooperators













Damon Point = Aquatic Lands???

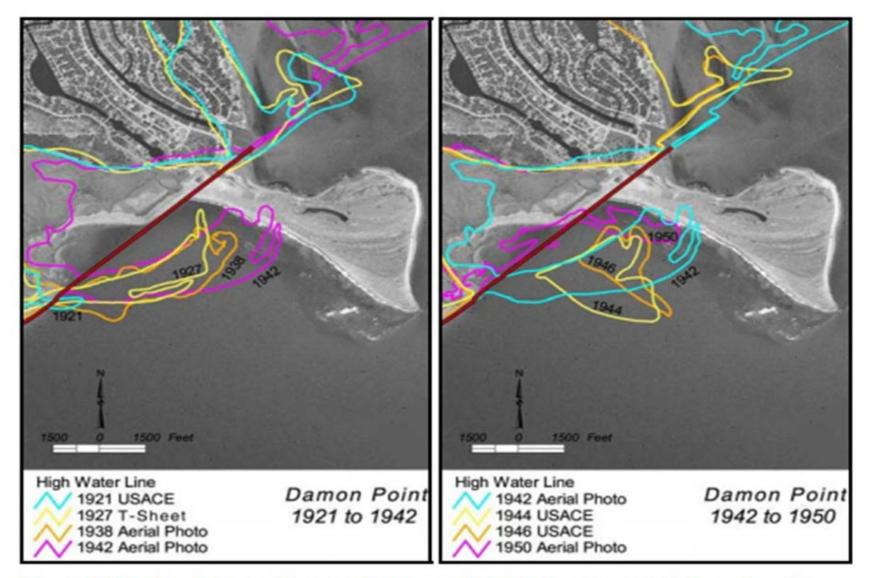


Figure 3-23. Evolution of Damon Point sand spit between completion of north jetty in 1916 and reconstruction in 1942, and post-reconstruction shoreline response by 1950

Damon Point = Aquatic Lands???




Figure 3-24. Evolution of Damon Point sand spit between 1950 and 1981

dnr.wa.gov

Damon Point = Aquatic Lands???


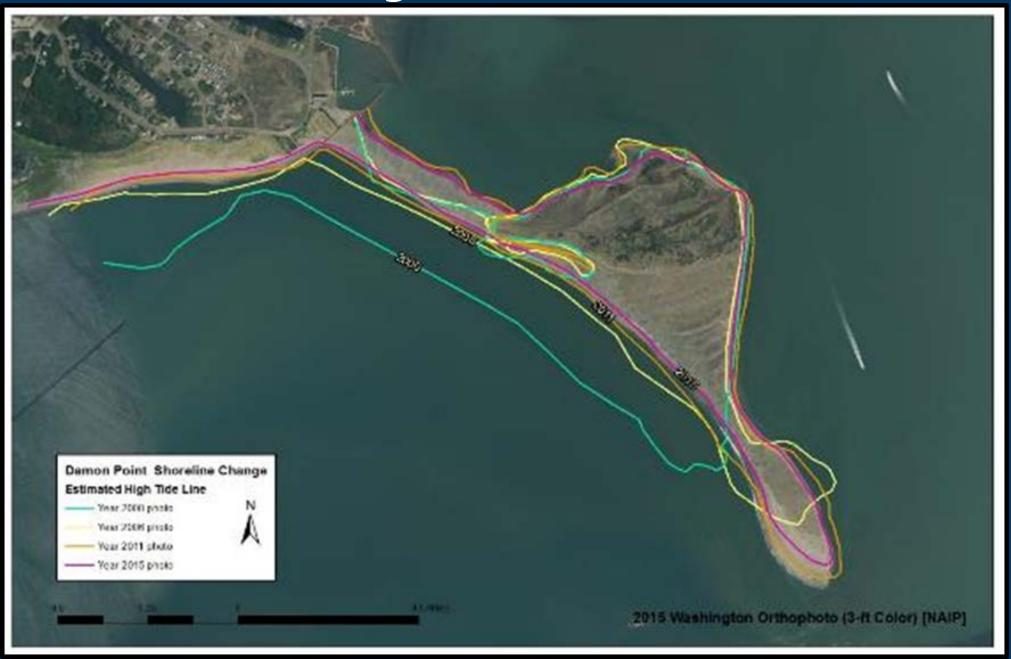


Figure 3-25. Evolution of Damon Point sand spit, 1981 to 2001

dnr.wa.gov

Changes Continue



Preserve & Restore Critical Habitat

Western Snowy Plover





Streaked Horned Lark



Public Use and Access







MATE NAME

Environmental Education

- Docents and volunteers at the CIC take groups on field trips of Damon Point.
- Currently there is no formal environmental education component developed





Restoration Phase 1



Restoration Phase 1 Before & After



Restoration Phase 2 – 2018 - 2020



QUESTIONS??

02.09.2018 14:18