

#### Welcomes & Introductions

Name, Title, Department





## **Meeting Objectives**

- 1. Review priority locations for water quality improvement from Source Assessment (15 minutes)
- 2. Begin implementation planning (60 minutes)
  - Priority areas for implementation.
  - Implementation goals, actions, and opportunities.
  - Implementation challenges.
  - Milestones, targets, and timelines for implementation.
  - Criteria to measure progress (performance measures).
  - Funding sources and implementation partners.
- 3. Next steps (10 minutes)

#### Where have we been?

- October 2020: Burnt Bridge Creek Source Assessment published
- February 2021: Burnt Bridge Creek Partnership kicked off
- March 2021: Implementation workgroups assigned
  - Stormwater and capital improvements
  - Operations and maintenance
  - Urban forestry and greenways
  - Sewer connection and septic systems
  - Public education and outreach
  - Other TBD: SEH America, local water use, and monitoring
- April-May 2021: Implementation Workgroups
  - Ecology having internal meeting about SEH America Facility

# Where are we going?

- June 2021: Submit completed worksheets to Ecology
- Summer 2021: Full Burnt Bridge Creek Partnership meeting Report out on what we learned at workgroups
- Summer 2021: External partnership meeting LCEP, Watershed Alliance, WSDOT, Clark County Clean water Division, Clark County Public Health, Clark Conservation District, LCFRB, etc.
- Fall 2021: Public Webinar
- January 2022: Internal Draft (City of Vancouver, Ecology, and EPA)
- Spring 2022: External Draft Burnt Bridge Creek Water Cleanup Plan
- Summer 2022: Publish Burnt Bridge Creek Water Cleanup Plan

# **Ecology's Objective**

- Lead City of Vancouver through a planning process that results in a Water Cleanup Plan that achieves EPA's requirements.
  - Identify causes of pollution.
  - Estimate pollutant reductions needed.
  - Describe implementation to achieve pollutant reductions
  - Estimate technical and financial assistance needed
  - Develop information and education component
  - Develop implementation schedule.
  - Establish milestones and targets
  - Develop criteria to measure progress
  - Monitor to evaluate effectiveness of implementation efforts.

# **Water Quality Priorities**



#### Burnt Bridge Creek Source Assessment

#### **TMDL Study-** Source Assessment

- Identify critical areas
- Identify shade deficits
- Bacteria load reductions needed
- Implementation recommendations



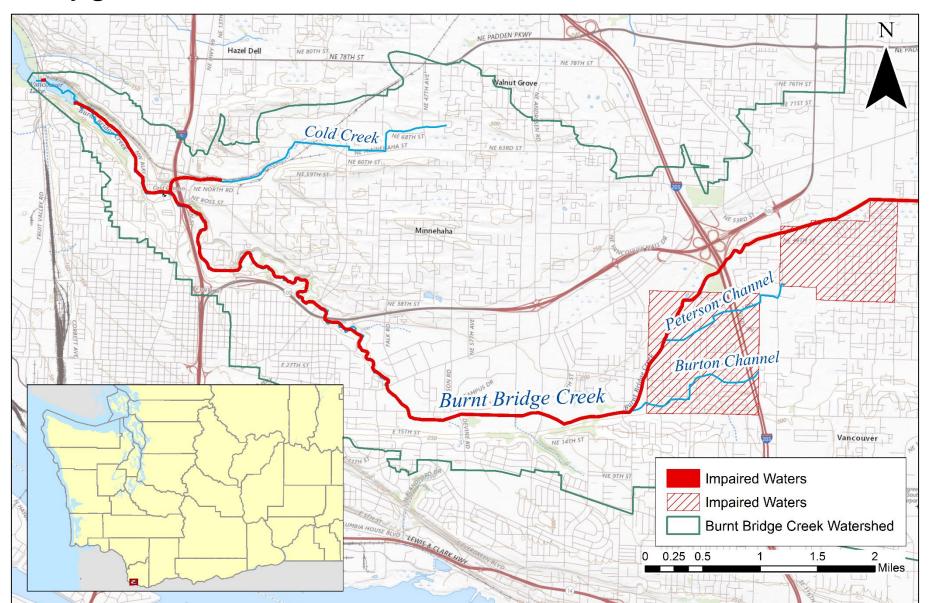
Burnt Bridge Creek Watershed Fecal Coliform Bacteria, Temperature, Dissolved Oxygen, and pH

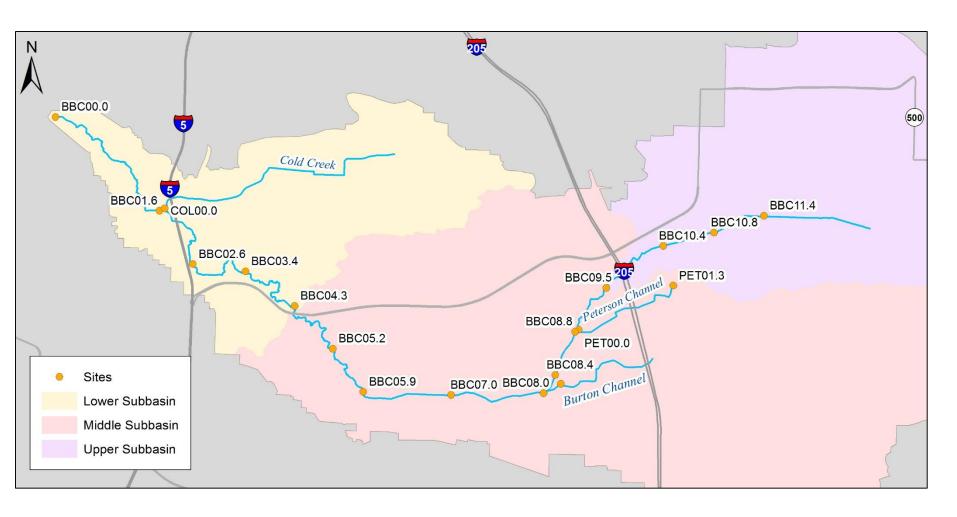
Source Assessment Report



October 2020 Publication 20-03-016

# **303d list -** Bacteria, Temperature, pH, and Dissolved Oxygen

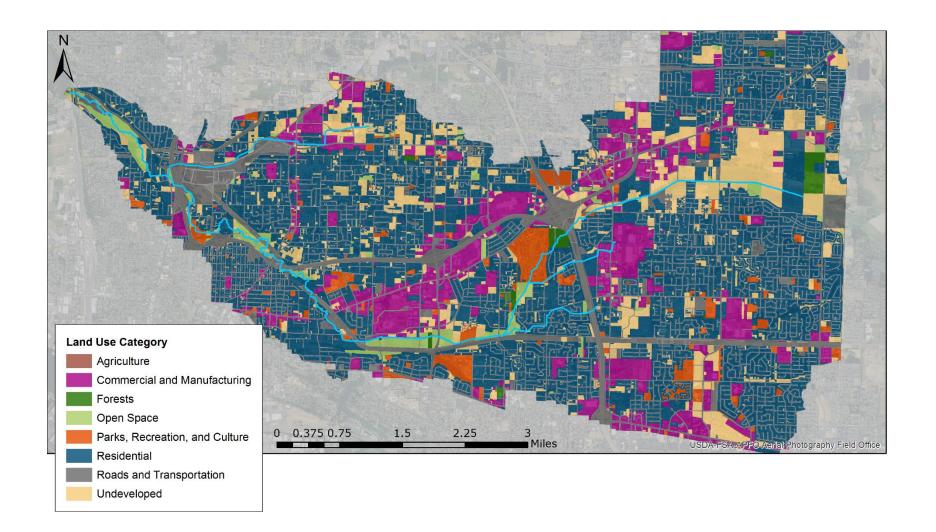


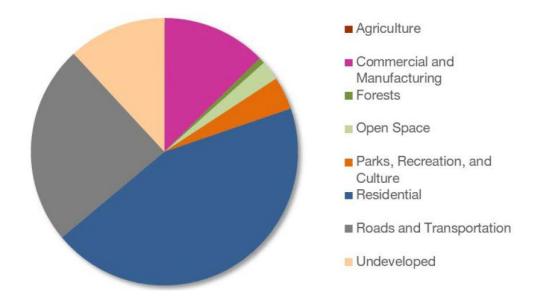


Lower = RM 0 to 5

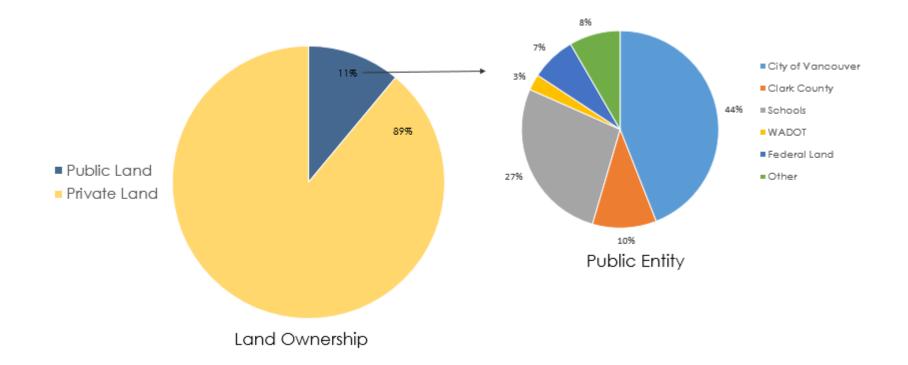
Middle = RM 5 to 10

Upper = RM 10 to 13





**Land Use Land Use Land Use Category** (acre) (%)Agriculture 0% 12 Commercial and Manufacturing 13% 2,333 134 1% Forests 445 2% Open Space Parks, Recreation, and Culture 736 4% Residential 8,174 44% Roads and Transportation 24% 4,478 Undeveloped 12% 2,201



Public Entity	Land Area (acre)	Land Area (%)
City of Vancouver	901	44%
Clark County	215	10%
Schools	554	27%
WSDOT	54	3%
Federal Land	151	7%
Other	171	8%

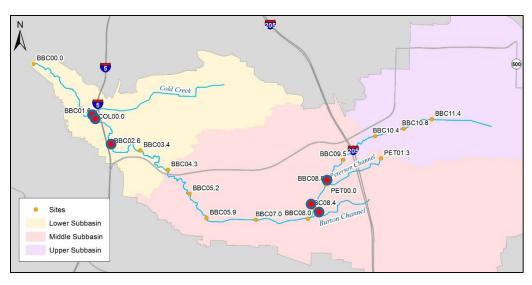
#### **Bacteria Priorities**



#### Recommendations

Focus bacteria reduction efforts to Middle & Lower watershed.

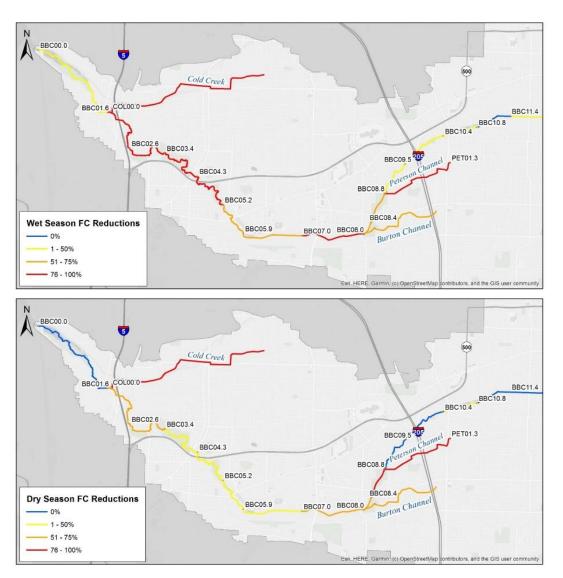
- Priority 1: Geometric means >200cfu/100ml in dry season
  - Peterson Channel
  - Burton Channel
  - Cold Creek
  - BBC 8.4
  - BBC 2.6
  - BBC 1.6



 Load reductions of over 75% are needed at all of these locations to meet water quality standards.

#### Recommendations

Focus bacteria reduction efforts to Middle & Lower watershed.



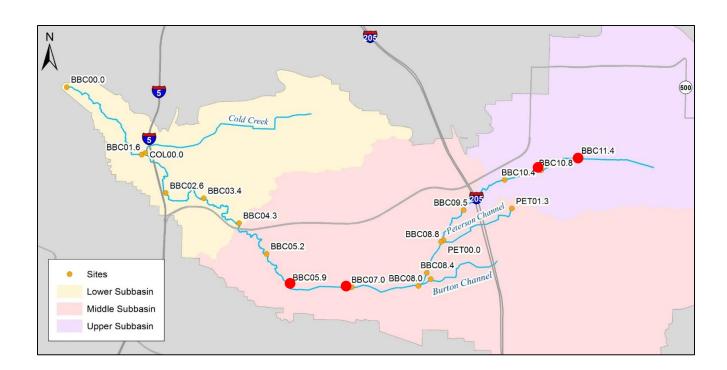
#### Summary

- Priority Areas (#1 and #2)
  - Tributaries: Peterson Channel, Cold Creek, Burton Channel, RM
  - Middle watershed
    - BBC08.4 during the dry season
    - BBC07.0 during the wet season
  - Lower watershed
    - BBC04.3, BBC03.4, BBC02.6, and BBC01.6 during the wet season.



# Dissolved Oxygen Priority Areas

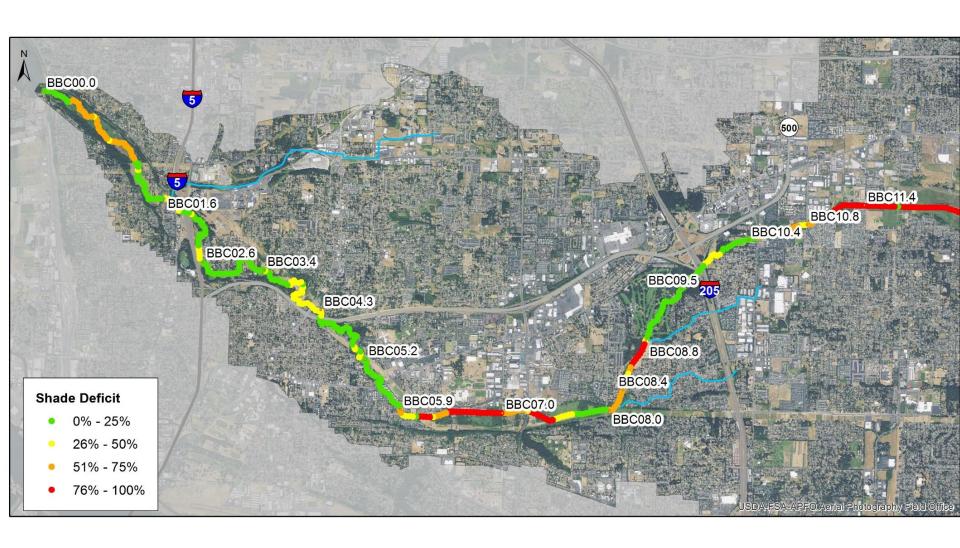
- Sites with most noncompliant days for DO
  - Upper watershed (BBC11.4, BBC10.8)
  - Middle watershed (BBC7.0 and BBC05.9)



# Temperature Priority areas

- Middle subbasin had highest number of days above criteria
  - BBC05.9 and BBC07.0
- Maximum temperatures at BBC0.00





#### **Riparian Restoration**

#### Riparian restoration

- Upper watershed = 62% average
  - River miles 12-13 = 87% shade deficit
  - River miles 11-12 = 73% shade deficit
- Middle watershed = 39% average
  - RM 8-9 = 44%
  - River miles 7-8 = 83%
  - RM 6-7 = 35%
- Lower watershed = 27% average
  - RM 4-5 = 36%
  - RM 1-2 = 31%
  - RM 0-1 = 43%

# Implementation Planning Review Worksheets



#### **Discussion topics**

- 1. What are your key messages? Who is your key audience?
- 2. Priority areas for implementation Subwatersheds, Catchments or Drainage areas, Neighborhoods, HOAs, Parks, Schools, Organizations or businesses, Priority demographics
- 3. Stormwater Public awareness, behavior change, stewardship
  - Lawn care and fertilizer use, private stormwater facilities, pet waste pickup
- 4. Urban forestry (preservation and restoration), tree planting, and backyard habitat
- 5. Agriculture and livestock
- 6. Sewer connection and septic systems
- 7. Private landowner outreach and technical assistance
- **8. Methods** Vancouver Water Resources Education Center, Student Watershed Monitoring Network, print material, websites, social media, videos, billboards, mailers newspapers, workshops, StoryMaps etc.
- 9. Community based social marketing

## Implementation Planning

- Resources, reports, or websites Ecology should reference for information
  - 1.
  - 2.
  - 3.

# **Implementation Planning**

- Priority areas for implementation
  - Examples
    - Subwatersheds
    - Catchments or Drainage areas
    - Neighborhoods
    - Parks
    - Schools
    - Organizations or businesses
    - Priority demographics

## **Implementation Planning**

#### Implementation challenges

- 1. ......
- 2. ......
- 3. ......

#### Milestones, Targets, and Timelines

Milestones	Target Date
1.	2023
2.	2025
3.	2027
4.	2030
5.	2033

# Criteria to measure implementation progress

#### Performance measures

Criteria to Measure Progress
1.
2.
3.
4.
<b>5.</b>

# Funding Sources and Partnerships

Funding Sources	
Implementation Partners	

# **Next Steps**



#### **Timeline**

- April-May 2021: Implementation Workgroups.
- June 1, 2021: Completed worksheets due to Ecology.
- Summer 2021: Full Burnt Bridge Creek Partnership meeting (report out on what we learned at workgroups)
- **Summer 2021:** External partnership meeting LCEP, Watershed Alliance, WSDOT, Clark County Clean water Division, Clark County Public Health, Clark Conservation District, LCFRB, etc.
- Fall 2021: Public Webinar
- October 2021: FY 2023 Funding Applications due!
- January 2022: Internal Draft (City of Vancouver, Ecology, and EPA)
- Spring 2022: External Draft Burnt Bridge Creek Water Cleanup Plan
- Summer 2022: Publish Burnt Bridge Creek Water Cleanup Plan

#### www.tinyurl.com/burntbridgecreek

# Burnt Bridge Creek Partnership for clean water



Return to Department of Ecology, website | Burnt Bridge Creek Source Assessment Report |
Report environmental complaints online

ECOLOGY

Burnt Bridge Creek Watershed Fecal Coliform Bacteria, Temperature, Dissolved Oxygen, and pH

Source Assessment Report



Orabe SEX Policates SHIS-III

#### What is the Burnt Bridge Creek Partnership?

The Burnt Bridge Creek watershed located in Vancouver, Washington, is on Washington State's polluted waters list (303d list) for warm water temperatures, bacteria, dissolved oxygen, and pH pollution problems, which drives the need to develop a Water Cleanup Plan. In October 2020, the Burnt Bridge Creek Source Assessment Report was published to identify critical areas for water quality improvement. This Source Assessment identifies portions of Burnt Bridge Creek that are not meeting water quality standards. The report also identifies the largest shade deficits in the watershed to focus tree planting efforts, and determines the bacteria reductions needed to meet water quality standards.

To implement recommendations from the Source Assessment, the <u>Burnt Bridge Creek Partnership</u> was formed in February 2021 to develop and implement the Water Cleanup Plan. This Water Cleanup Plan will focus on best management practices and implementation actions to improve water quality. The Partnership will meet regularly through 2022.

Questions about the Burnt Bridge Creek Partnership should be directed to <u>Devan Rostorfer</u>. Water Quality Specialist, Washington State Department of Ecology.

#### Past Events & Meeting Materials

- . February 2, 2021 Burnt Bridge Creek Partnership kickoff meeting
  - Agenda February 2021
  - Presentation Overview of process
  - Presentation Burnt Bridge Creek Source Assessment
  - Burnt Bridge Creek Source Assessment Report
  - · Meeting Summary February 2021

#### Local Resources

- · City of Vancouver Stormwater, Surface Water, and Groundwater Utility
- City of Vancouver Urban Forestry
- City of Vancouver Water Resources Education Center
- City of Vancouver Sewer System & Wastewater Treatment Facilities
- Stormwater Partners of Southwest Washington
- Burnt Bridge Creek Trail
- · Explore Your Watershed
- Project Restore

#### FY 2023 Call for Projects

#### **Grant Funding Opportunities**

- One of our regional goals is to help local jurisdictions develop competitive applications for Ecology Water Quality grants.
- To encourage communication earlier in the process and provide more time for project proposal development, Ecology is asking interested applicants to complete a short "Notice of Intent" form by June 15, 2021.
- Ecology will still host statewide application workshops in August and the final applications are due October 12, 2021.
- For more details please visit <a href="https://tinyurl.com/ECY-SWRO-Grants">https://tinyurl.com/ECY-SWRO-Grants</a>, or contact Leanne Whitesell, Regional Fund Coordinator, *Nonpoint Activity Projects*, (360) 407-6295 or <a href="mailto:Leaw461@ecy.wa.gov">Leaw461@ecy.wa.gov</a>.





# APPENDIX: Recommendations from Source Assessment

#### **Public Education and outreach**

- Provide public outreach and education activities throughout the local watershed community about the effects of nonpoint pollution to water quality and human health. This includes nonpoint pollution from pet waste and recreational activities at parks and greenways on the waterfront of Burnt Bridge Creek and its tributaries.
- Increase outreach to private landowners to encourage voluntary implementation of water quality BMPs on streamside properties. These outreach efforts should be targeted towards the following audiences:
  - Agricultural landowners with properties adjacent to Burnt Bridge Creek and its tributaries.
     Agricultural landowners in areas where there are known bacteria issues are a priority for outreach.
  - Homeowners with septic systems that are past due for inspection and maintenance on properties adjacent to Burnt Bridge Creek and its tributaries. Septic system owners in areas where there are known bacteria issues are a priority for outreach, as well as, homeowners that are eligible for Vancouver's Sewer Connection Incentive Program (SCIP).
  - Public and private landowners with riparian properties adjacent to the highest shade deficits on the Burnt Bridge Creek mainstem and tributaries. Outreach to these landowners to promote tree planting and riparian restoration is a priority
  - Homeowners Associations (HOAs) with private stormwater facilities and residential landowners with impervious surfaces on their properties that would help improve water quality by implementing pollution prevention and source control activities.